

PLANNING PROPOSAL

Amendment to the Cessnock Local Environmental Plan 2011

1443 Wine Country Drive ROTHBURY Rezoning of LOT 11 DP 1105639

Version 1.2

28 April 2017

Contact: Mr Iain Rush

Telephone: 02 4993 4155

Email: iain.rush@cessnock.nsw.gov.au

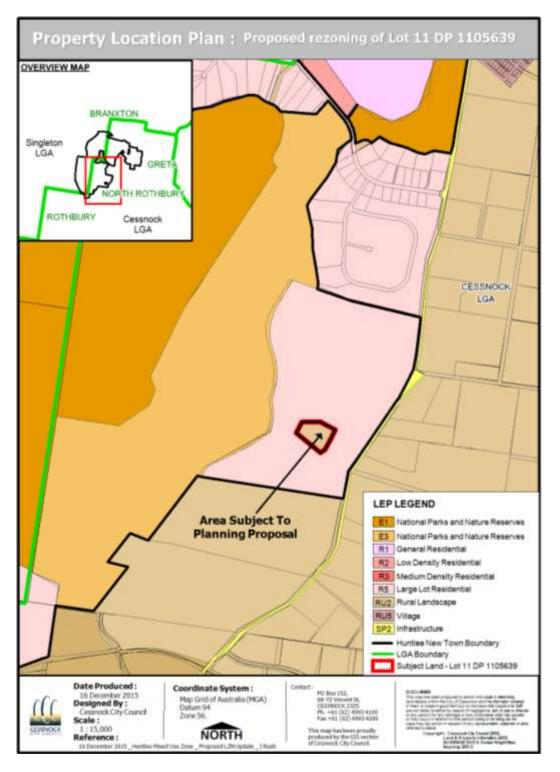
TABLE of CONTENTS

PART 1:	OBJECTIVES and OUTCOMES	3
PART 2:	EXPLANATION of PROVISIONS	4
PART 3:	JUSTIFICATION	5
Section A:	Need for Proposal	5
1 Resul	ting from a Strategic Study or Report	5
2 Plann	ng Proposal as best way to achieve to objectives	5
Section B:	Relationship to Strategic Planning Framework	5
3 Consi	stency with Objectives and Actions within Regional Strategies	5
4 Consi	stency with State Environmental Planning Policies	6
5 Consi	stency with s.117 Ministerial Directions for Local Plan Making	11
Section C:	Environmental, Social and Economic Impact	19
6 Impac	t on Threatened Species	19
7 Enviro	nmental Impact	19
8 Socia	and Economic Impacts	21
Section D:	State and Commonwealth Interests	21
9 Adequ	ate Public Infrastructure	21
10 Consu	ultation with State and Commonwealth Authorities	22
PART 4:	/IAPPING	24
PART 5:	COMMUNITY CONSULTATION	25
PART 6: F	PROJECT TIMELINE	26
Tables		
Table 1: Rel	evant State Environmental Planning Policies	6
Table 2: Rele	evant s.117 Ministerial Directions	11
Figures		
Figure 1: Sub	ject Site and Land Use Zones	3
Appendic	es	
Appendix 1:	Council Report and Minutes	28
Appendix 2:	Heads of Agreement	40
Appendix 3:	Mapping Amendments	43
Appendix 4:	Agency Consultation Responses	48
Appendix 5:	Post Exhibition Report to Council	56

PART 1: OBJECTIVES and OUTCOMES

The objective of the Planning Proposal is to rezone Lot 11 DP 1105639, known as 1443 Wine Country Drive Rothbury, from RU2 Rural Landscape Zone to R5 Large Lot Residential Zone and amend the minimum lot size of the site from 40 hectares to 2,000m². The Planning Proposal will ensure that the zoning of the subject site reflects the desired future character of land in the immediate area, which was rezoned R5 Large Lot Residential as a component of the Huntlee New Town State Significant Development.

Figure 1: Subject Site and Land Use Zones



PART 2: EXPLANATION of PROVISIONS

The Planning Proposal was lodged with Council on 11 November 2015 and relates to Lot 11 DP 1105639, known as 1443 Wine Country Drive Rothbury. The subject site was previously zoned 1(a) Rural 'A' Zone under the Cessnock Local Environmental Plan (LEP) 1989 before its transition to RU2 Rural Landscape Zone under the LEP 2011.

Approximately 80 hectares of land surrounding the subject site was rezoned from 1(a) Rural 'A' Zone to R5 Large Lot Residential Zone on 9 January 2009 as a component of the Huntlee State Significant Development. It is anticipated that the R5 zoned land immediately surrounding the subject site will provide for approximately 120 rural residential allotments as a component of Stage 1 of Huntlee. It is anticipated that the allotments will be serviced with reticulated electricity, telecommunications, water and sewer.

It is unclear why the subject site was not included by the State Government with the rezoning of the adjoining Huntlee land. The proponent has advised that the land owner had assumed the subject site would be included, given its proximity to Huntlee; however, this did not occur. Therefore, the subject land remains an isolated and significantly undersized parcel of rural zoned land.

The Planning Proposal seeks to rezone Lot 11 DP 1105639, known as 1443 Wine Country Drive Rothbury, from RU2 Rural Landscape Zone to R5 Large Lot Residential Zone and amend the minimum lot size of the land from 40 hectares to 2,000m².

PART 3: JUSTIFICATION

In accordance with the Department of Planning and Environment's "Guide to Preparing Planning Proposals", this section provides a response to the following issues:

Section A: Need for Proposal;

Section B: Relationship to Strategic Planning Framework;
 Section C: Environmental, Social and Economic Impact; and

Section D: State and Commonwealth Interests

Section A: Need for Proposal

1 Resulting from a Strategic Study or Report

The Planning Proposal is not the direct result of any strategic study or report. The Proposal seeks to address an anomaly whereby the subject site has retained a rural zoning while land surrounding the site was rezoned rural residential as a component of the Huntlee State Significant Development.

2 Planning Proposal as best way to achieve to objectives

Amending the land use zone and minimum lot size of the subject site is considered to be the most appropriate way to achieve the objectives of the Planning Proposal.

Section B: Relationship to Strategic Planning Framework

3 Consistency with Objectives and Actions within Regional Strategies

Hunter Regional Plan 2036

The Hunter Regional Plan 2036 supersedes the Lower Hunter Regional Strategy 2006 and provides the overarching framework to guide the NSW Government's land use planning priorities and decisions to 2036. The subject land falls within the Greater Newcastle Metropolitan Area.

The wider Branxton-Huntlee area is specifically identified for major urban growth in the Hunter Regional Plan 2036 and is already significantly zoned for that purpose. While the Planning Proposal will not significantly increase the supply of large lot residential land, it will assist in bringing about the objective of the Hunter Regional Plan 2036 to provide greater housing choice in infill and greenfield locations.

Community Strategic Plan - Our People, Our Place, Our Future

The Proposal is considered to be consistent with the objectives of Council's Community Strategic Plan, specifically Objective 3.1, Protecting and Enhancing the Natural Environment and the Rural Character of the Area.

City Wide Settlement Strategy 2010

Council's City Wide Settlement Strategy supports opportunities for infill, small area rezonings for the purpose rural residential development. The role of rural residential development in the adopted settlement hierarchy is to support the growth of villages

and urban centres and to provide some limited additional lifestyle choice. The Proposal will support the growth of Huntlee by providing additional lots for residential development.

In terms of rural or large lot housing, the CWSS also seeks to consider the appropriate size for such development. The Strategy notes that the emergence of fully serviced residential lifestyle lots is reflective of the demand for larger residential lots. In response the CWSS proposed that 2000sqm - 4000sqm sized lots should be considered appropriate for areas that are serviced. The proposal is therefore considered consistent with the CWSS in regards to the form/density of housing proposed.

4 Consistency with State Environmental Planning Policies

An assessment of relevant SEPPs against the planning proposal is provided in the table below.

Table 1: Relevant State Environmental Planning Policies

SEPP	Relevance	Consistency and Implications
SEPP 1 - Development Standards	The SEPP makes development standards more flexible. It allows councils to approve a development proposal that does not comply with a set standard where this can be shown to be unreasonable or unnecessary.	Not applicable to the subject site.
SEPP 14 – Coastal Wetlands	Not Applicable to LGA	Not Applicable to LGA
SEPP 15 - Rural Land Sharing Communities	The SEPP provides for multiple occupancy development, with council consent, in rural and non-urban zones, subject to a list of criteria in the policy.	Consistent. Nothing in the Planning Proposal affects the aims and provisions of the SEPP.
SEPP 19 – Bushland in Urban Areas	Not Applicable to LGA	Not Applicable to LGA
SEPP 21 - Caravan Parks	The SEPP provides for development for caravan parks.	Consistent. The Planning Proposal will not change the permissibility of Caravan Parks within the subject site; therefore, will not affect the aims and provisions of the SEPP.
SEPP 26 – Littoral Rainforests	Not Applicable to LGA	Not Applicable to LGA
SEPP 29 – Western Sydney Recreation Area	Not Applicable to LGA	Not Applicable to LGA
SEPP 30 - Intensive Agriculture	The SEPP provides considerations for consent for intensive agriculture.	Consistent. Although the Planning Proposal will prohibit intensive agriculture within the subject site, it is considered that the agricultural viability of the property is already severely limited, given the property's size, existing land uses occurring on site, and proximity to

SEPP	Relevance	Consistency and Implications
		other land zoned for rural residential purposes.
SEPP 32 - Urban Consolidation (Redevelopment of Urban Land)	The SEPP makes provision for the re-development of urban land suitable for multi-unit housing and related development.	The SEPP is not applicable to rural or rural residential zoned land.
SEPP 33 - Hazardous & Offensive Development	The SEPP provides considerations for consent for hazardous & offensive development.	Consistent. Nothing in this Planning Proposal affects the aims and provisions of this SEPP.
SEPP 36 - Manufactured Homes Estates	The SEPP makes provision to encourage manufactured homes estates through permitting this use where caravan parks are permitted and allowing subdivision.	Consistent. The proposal will not change the permissibility of Manufactured Home Estates within the subject site; therefore, will not affect the aims and provisions of the SEPP.
SEPP 39 – Spit Island Bird Habitat	Not Applicable to LGA	Not Applicable to LGA
SEPP 44 - Koala Habitat Protection	This SEPP applies to land across NSW that is greater than 1 hectare and is not a National Park or Forestry Reserve. The SEPP encourages the conservation and management of natural vegetation areas that provide habitat for koalas to ensure permanent free-living populations will be maintained over their present range.	Consistent. While the site is considered to constitute 'Potential Koala Habitat' as defined in the SEPP, no evidence of Koala was found within the site and no individuals were observed following a fauna assessment. As a result, the site is not considered to constitute core Koala habitat under SEPP 44 and no further provisions of the SEPP 44 apply.
SEPP 47 – Moore Park Showground	Not Applicable to LGA	Not Applicable to LGA
SEPP 50 - Canal Estate Development	The SEPP bans new canal estates from the date of gazettal, to ensure coastal and aquatic environments are not affected by these developments.	Consistent. Nothing in this Planning Proposal affects the aims and provisions of the SEPP.
SEPP 52 – Farm Dams and Other works in Land and Water Management Plan Areas	Not Applicable to LGA	Not Applicable to LGA
SEPP 55 - Remediation of Land	This SEPP applies to land across NSW and states that land must not be developed if it is unsuitable for a proposed use because of contamination	Consistent. The land is not known to contain contamination that would render the land unsuitable for its intended purpose.
SEPP 59 – Central Western Sydney Regional Open Space and Residential	Not Applicable to LGA	Not Applicable to LGA
SEPP 62 -	The SEPP relates to	Consistent. Nothing in this

SEPP	Relevance	Consistency and Implications
Sustainable Aquaculture	development for aquaculture and to development arising from the rezoning of land and is of relevance for site specific rezoning proposals.	Planning Proposal affects the aims and provisions of this SEPP.
SEPP 64 - Advertising and Signage	The SEPP aims to ensure that outdoor advertising is compatible with the desired amenity and visual character of an area, provides effective communication in suitable locations and is of high quality design and finish.	Consistent. Nothing in this Planning Proposal affects the aims and provisions of this SEPP.
SEPP 65 - Design Quality of Residential Development	The SEPP relates to residential flat development across the state through the application of a series of design principles. Provides for the establishment of Design Review Panels to provide independent expert advice to councils on the merit of residential flat development.	Consistent. Nothing in this Planning Proposal affects the aims and provisions of this SEPP.
SEPP 70 – Affordable Rental Housing (Revised Schemes)	The SEPP provides for an increase in the supply and diversity of affordable rental and social housing in NSW.	Consistent. Nothing in this Planning Proposal affects the aims and provisions of this SEPP.
SEPP 71 – Coastal Protection	Not Applicable to LGA	Not Applicable to LGA
SEPP Affordable Rental Housing 2009	The aims of this Policy are as follows: (a) to provide a consistent planning regime for the provision of affordable rental housing, (b) to facilitate the effective delivery of new affordable rental housing by providing incentives by way of expanded zoning permissibility, floor space ratio bonuses and non-discretionary development standards, (c) to facilitate the retention and mitigate the loss of existing affordable rental housing, (d) to employ a balanced approach between obligations for retaining and mitigating the loss of existing affordable rental housing, and incentives for the development of new affordable rental housing, (e) to facilitate an expanded role	Consistent. Nothing in this Planning Proposal affects the aims and provisions of this SEPP.

SEPP	Relevance	Consistency and Implications
	for not-for-profit-providers of affordable rental housing, (f) to support local business centres by providing affordable rental housing for workers close to places of work, (g) to facilitate the development of housing for the homeless and other d is advantaged people who may require support services, including group homes and supportive accommodation.	
SEPP Building Sustainability Index: BASIX 2004	The SEPP provides for the implementation of BASIX throughout the State.	Consistent. The provisions of this SEPP will be considered in the assessment of any future residential development upon the site.
SEPP Exempt and Complying Development Codes 2008	The SEPP provides exempt and complying development codes that have State-wide application, identifying, in the General Exempt Development Code, types of development that are of minimal environmental impact that may be carried out without the need for development consent; and, in the General Housing Code, types of complying development that may be carried out in accordance with a complying development certificate.	Consistent. Nothing in this Planning Proposal affects the aims and provisions of this SEPP.
SEPP Housing for Seniors or People with a Disability 2004	The SEPP aims to encourage provision of housing for seniors, including residential care facilities. The SEPP provides development standards.	Consistent. The Planning Proposal will not change the permissibility of seniors housing within the subject site; therefore, will not affect the aims and provisions of the SEPP.
SEPP Infrastructure 2007	The SEPP provides a consistent approach for infrastructure and the provision of services across NSW, and to support greater efficiency in the location of infrastructure and service facilities.	Consistent. Nothing in this Planning Proposal affects the aims and provisions of this SEPP.
SEPP (Kosciuszko National Park – Alpine Resorts) 2007	Not Applicable to LGA	Not Applicable to LGA
SEPP (Kurnell Peninsula) 1989	Not Applicable to LGA	Not Applicable to LGA
SEPP Major	The SEPP defines certain	Consistent. Nothing in this

File No. 18/2015/7/1			
SEPP	Relevance	Consistency and Implications	
Development 2005	developments that are major projects to be assessed under Part 3A of the Environmental Planning and Assessment Act 1979 and determined by the Minister for Planning. It also provides planning provisions for State significant sites. In addition, the SEPP identifies the council consent authority functions that may be carried out by Joint Regional Planning Panels (JRPPs) and classes of regional development to be determined by JRPPs.	Planning Proposal affects the aims and provisions of this SEPP.	
SEPP Mining, Petroleum Production and Extractive Industries 2007	The SEPP aims to provide proper management of mineral, petroleum and extractive material resources and ESD.	Consistent. Nothing in this Planning Proposal affects the aims and provisions of this SEPP.	
SEPP	The aims of this Policy are as	Consistent. Nothing in this	
Miscellaneous Consent Provisions 2007	follows: (a) to provide that the erection of temporary structures is permissible with consent across the State, (b) to ensure that suitable provision is made for ensuring the safety of persons using temporary structures, (c) to encourage the protection of the environment at the location, and in the vicinity, of temporary structures by specifying relevant matters for consideration, (d) to provide that development comprising the subdivision of land, the erection of a building or the demolition of a building, to the extent to which it does not already require development consent under another environmental planning instrument, cannot be carried out except with	Planning Proposal affects the aims and provisions of this SEPP.	
SEPP Penrith	development consent. Not Applicable to LGA	Not Applicable to LGA	
Lakes Scheme 1989			
SEPP Rural Lands 2008	The SEPP aims to facilitate economic use and development of rural lands, reduce land use conflicts and provides	Consistent. It is considered that the agricultural viability of the property is already significantly limited, given the property's size,	

SEPP	Relevance	Consistency and Implications
	development principles.	existing land uses occurring on site, and proximity to other land zoned for rural residential purposes.
SEPP 53 Transitional Provisions 2011	Not Applicable to LGA	Not Applicable to LGA
SEPP State and Regional Development 2011	The SEPP aims to identify development and infrastructure that is State significant and confer functions on the Joint Regional Planning Panels (JRPPs) to determine development applications.	Consistent. Nothing in this Planning Proposal affects the aims and provisions of this SEPP.
SEPP (Sydney Drinking Water Catchment 2011)	Not Applicable to LGA	Not Applicable to LGA
SEPP Sydney Region Growth Centres 2006	Not Applicable to LGA	Not Applicable to LGA
SEPP (Three Ports_ 2013	Not Applicable to LGA	Not Applicable to LGA
SEPP (Urban Renewal) 2010	Not Applicable to LGA	Not Applicable to LGA
SEPP (Western Sydney Employment Area) 2009	Not Applicable to LGA	Not Applicable to LGA
SEPP (Western Sydney Parklands) 2009	Not Applicable to LGA	Not Applicable to LGA

5 Consistency with s.117 Ministerial Directions for Local Plan Making

An assessment of relevant s.117 Directions against the planning proposal is provided in the table below.

Table 2: Relevant s.117 Ministerial Directions

Min	isterial Direction	Objective of Direction	Consistency and Implication	
1	1 EMPLOYMENT AND RESOURCES			
1.1	Business and Industrial Zones	The objectives of this direction are to: (a) encourage employment growth in suitable locations,	Not applicable, as the Planning Proposal does not relate to an existing or proposed business or industrial zone.	
		(b) protect employment land in business and industrial zones, and		
		(c) support the viability of identified strategic centres.		

File No. 18/2	2015/7/1
---------------	----------

Mini	sterial Direction	Objective of Direction	Consistency and Implication	
1.2	Rural Zones	The objective of this direction is to protect the agricultural production value of rural land.	Inconsistent. The Planning Proposal is considered to be of minor significance. The agricultural viability of the land is already significantly limited, given the property's size, existing land uses occurring on site, and proximity to other land zoned for rural residential purposes.	
1.3	Mining, Petroleum Production and Extractive Industries	The objective of this direction is to ensure that the future extraction of State or regionally significant reserves coal, other minerals, petroleum and extractive materials are not compromised by inappropriate development.	Consistent. Nothing in this Planning Proposal is contrary to the objectives of the Ministerial Direction.	
1.4	Oyster Aquaculture	The objectives of this direction are: (a) to ensure that Priority Oyster Aquaculture Areas and oyster aquaculture outside such an area are adequately considered when preparing a planning proposal, (b) to protect Priority Oyster Aquaculture Areas and oyster aquaculture outside such an area from land uses that may result in adverse impacts on water quality and consequently, on the health of oysters and oyster consumers.	Not Applicable to LGA	
1.5	Rural lands	The objectives of this direction are to: (a) protect the agricultural production value of rural land, (b) facilitate the orderly and economic development of rural lands for rural and related purposes.	Inconsistent. The Planning Proposal is considered to be of minor significance. The agricultural viability of the subject site is already severely limited, given the property's size, existing land uses occurring on site, and proximity to other land zoned for rural residential purposes.	
2 E	2 ENVIRONMENT AND HERITAGE			
2.1	Environmental Protection Zones	The objective of this direction is to protect and conserve environmentally sensitive areas.	Consistent. The Planning Proposal will include provisions where necessary that facilitate the protection and conservation of environmentally sensitive areas.	
2.2	Coastal Protection	The objective of this direction is to implement the principles in	Not Applicable to LGA	

File	Nο	18	/201	15/7/	1

Mini	sterial Direction	Objective of Direction	Consistency and Implication
2.3	Heritage Conservation	the NSW Coastal Policy. The objective of this direction is to conserve items, areas, objects and places of environmental heritage significance and indigenous heritage significance.	Consistent. The site is not known to contain items of heritage value. Consultation has occurred with the NSW Local Aboriginal Land Council and NSW Office of Environmental and Heritage to ascertain whether the site contains any items of Aboriginal significance. Advice provided that no further assessment is required at the regarding phase.
2.4	Recreation Vehicle Areas	The objective of this direction is to protect sensitive land or land with significant conservation values from adverse impacts from recreation vehicles.	at the rezoning phase. Consistent. The Planning Proposal does not seek to rezone land for the purpose of a recreation vehicle area.
3 F	HOUSING, INFRAS	STRUCTURE AND URBAN DEVE	LOPMENT
3.1	Residential Zones	The objectives of this direction are: (a) to encourage a variety and choice of housing types to provide for existing and future housing needs, (b) to make efficient use of existing infrastructure and services and ensure that new housing has appropriate access to infrastructure and services, and (c) to minimise the impact of residential development on the environment and resource lands.	Consistent. The site has an existing connection to a reticulated electricity and telecommunication service. Options for servicing the site with water and sewer are presently limited to rainwater tanks and onsite wastewater management systems. Council's Development Control Plan 2010 does not specifically require subdivisions located beyond two kilometres of serviced areas to be connected to a reticulated water and sewer service. Availability of reticulated water and sewer at the site will be largely dependent upon the timing of Stage 1 of the adjacent Huntlee development, which is expected to be connected to a reticulated service constructed by Huntlee Water.
3.2	Caravan parks and Manufactured Home Estates	The objectives of this direction are: (a) to provide for a variety of housing types, and (b) to provide opportunities for caravan parks and manufactured home estates.	Consistent. The Planning Proposal will not change the permissibility of Caravan Parks within the subject site; therefore, the Planning Proposal is considered to be consistent with this Direction.

Mini	sterial Direction	Objective of Direction	Consistency and Implication			
3.3	Home Occupations	The objective of this direction is to encourage the carrying out of low-impact small businesses in dwelling houses.	Consistent. Home occupations are permitted without consent in the proposed R5 Large Lot Residential Zone.			
3.4	Integrating Land Use and Transport	The objective of this direction is to ensure that urban structures, building forms, land use locations, development designs, subdivision and street layouts achieve the following planning objectives: (a) improving access to housing, jobs and services by walking, cycling and public transport, and (b) increasing the choice of available transport and reducing dependence on cars, and (c) reducing travel demand including the number of trips generated by development and the distances travelled, especially by car, and (d) supporting the efficient and viable operation of public transport services, and (e) providing for the efficient movement of freight.	Consistent. The road network surrounding the site is expected to be upgraded as a component of Stage 1 of the Huntlee development, including the construction of a new road to the immediate east of the site.			
3.5	Development Near Licensed Aerodromes	The objectives of this direction are: (a) to ensure the effective and safe operation of aerodromes, and (b) to ensure that their operation is not compromised by development that constitutes an obstruction, hazard or potential hazard to aircraft flying in the vicinity, and (c) to ensure development for residential purposes or human occupation, if situated on land within the Australian Noise Exposure Forecast (ANEF) contours of between 20 and 25, incorporates appropriate mitigation measures so that the development is not adversely affected by aircraft noise.	Consistent. The proposal is not in the vicinity of a licensed aerodrome.			

Ministerial Direct	ion Objective of Direction	Consistency and Implication
Ministerial Direct	•	Consistency and Implication
3.6 Shooting Ranges	The objectives are: (a) to maintain appropriate levels of public safety and amenity when rezoning land adjacent to an existing shooting range,	Consistent. The proposal does not relate to land adjacent to a shooting range.
	 (b) to reduce land use conflict arising between existing shooting ranges and rezoning of adjacent land, (c) to identify issues that must be addressed when giving 	
	consideration to rezoning land adjacent to an existing shooting range.	
4 HAZARD AND	RISK	
4.1 Acid Sulfate Soils	The objective of this direction is to avoid significant adverse environmental impacts from the use of land that has a probability of containing acid sulphate soils	Planning Proposal is contrary to the objectives of this Direction.
4.2 Mine Subsidence Unstable La	property and the environment on land identified as unstable or potentially subject to mine subsidence.	a mine subsidence district and previous environmental studies have identified that the land is not undermined. Further consultation will occur with the NSW Mine Subsidence Board should the Planning Proposal proceed.
4.3 Flood Prone Land	The objectives of this direction are: (a) to ensure that development of flood prone land is consistent with the NSW Government's Flood Prone Land Policy and the principles of the Floodplain Development Manual 2005, and (b) to ensure that the provisions of an LEP on flood prone land is commensurate with flood hazard and includes consideration of the potential flood impacts both on and off the subject land.	Inconsistent. At its nearest point, the site is approximately 150 metres from Black Creek. Council's flood modelling for Black Creek, adopted on 18 November 2015, identifies that a minor portion of the site is impacted by flooding during a 1 percent Annual Exceedance Probability (AEP) event. The impact of flooding is considered to be of minor significance. Previous flood assessments carried out in relation to the surrounding Huntlee State Significant Site concluded that the subject property and surrounding land is suitable for rural residential development and that a continuously rising evacuation

Mini	sterial Direction	Objective of Direction	Consistency and Implication		
			route is achievable to Wine Country Drive. Additionally, results of previous hydraulic modelling suggest that areas of the floodplain located above 1 percent AEP event flood extent would be classified as either flood storage or flood fringe. The design approach adopted for flood affected lots within the surrounding Huntlee precinct has been to designate indicative building areas above the 1 percent AEP line at the subdivision stage.		
4.4	Planning for Bushfire Protection	The objectives of this direction are: (a) to protect life, property and the environment from bush fire hazards, by discouraging the establishment of incompatible land uses in bush fire prone areas, and (b) to encourage sound management of bush fire prone areas.	Consistent. Consultation has occurred with the NSW Rural Fire Service (RFS). The RFS has advised that it has no objections to the planning proposal. The majority of the site is mapped as bushfire prone land. A bushfire assessment has been undertaken and concludes the site can be developed to meet the requirements of <i>Planning for Bushfire Protection 2006</i> and comply with Planning for Bushfire Protection Guidelines and the <i>Rural Fires Act 1997</i> . This includes provision of asset protection zones; appropriate access standards for those involved in evacuation; adequate water supply and pressures; Emergency management arrangements and suitable landscaping, to limit fire spreading to a building. Further consultation will occur with the NSW Rural Fire Service Council in relation to the Planning Proposal.		
5 F	5 REGIONAL PLANNING				
5.1	Implementation of Regional Strategies	The objective of this direction is to give legal effect to the vision, land use strategy, policies, outcomes, and actions contained in regional strategies.	Consistent. The wider Branxton-Huntlee area is specifically identified for major urban growth in the Hunter Regional Plan 2036 and is already significantly zoned for that purpose. While the Planning Proposal will not significantly increase the supply of large lot residential land, it will assist in bringing about the		

Ministerial Direction		Objective of Direction	Consistency and Implication
			objective of the Hunter Regional Plan 2036 to provide greater housing choice in infill and greenfield locations.
5.2	Sydney Drinking Water Catchment	The objective of this Direction is to protect water quality in the Sydney drinking water catchment.	Not Applicable to LGA
5.3	Farmland of State and Regional Significance on the NSW Far North Coast	The objectives of this direction are: (a) to ensure that the best agricultural land will be available for current and future generations to grow food and fibre, (b) to provide more certainty on the status of the best agricultural land, thereby assisting councils with their local strategic settlement planning, and (c) to reduce land use conflict arising between agricultural use and non-agricultural use of farmland as caused by urban encroachment into farming areas.	Not Applicable to LGA
5.4	Commercial and Retail Development along the Pacific Highway, North Coast	The objectives for managing commercial and retail development along the Pacific Highway are: (a) to protect the Pacific Highway's function, that is to operate as the North Coast's primary inter- and intra-regional road traffic route; (b) to prevent inappropriate development fronting the highway (c) to protect public expenditure invested in the Pacific Highway, (d) to protect and improve highway safety and highway efficiency, (e) to provide for the food, vehicle service and rest needs of travellers on the highway, and (f) to reinforce the role of retail and commercial development in town	Not Applicable to LGA

Ministerial Direction		Objective of Direction	Consistency and Implication		
		best serve the populations of the towns.			
5.5	Development in the vicinity of Ellalong, Paxton and Millfield (Cessnock LGA)	(Revoked 18 June 2010)	No longer applicable to the LGA.		
5.6	Sydney to Canberra Corridor	(Revoked 10 July 2008. See amended Direction 5.1)	Not Applicable to LGA		
5.7	Central Coast	(Revoked 10 July 2008. See amended Direction 5.1)	Not Applicable to LGA		
5.8	Second Sydney Airport: Badgerys Creek	The objective of this direction is to avoid incompatible development in the vicinity of any future second Sydney Airport at Badgerys Creek.	Not Applicable to LGA		
5.9	North West Rail Link Corridor Strategy	The objectives of this direction are to: (a) promote transit-oriented development and manage growth around the eight train stations of the North West Rail Link (NWRL) (b) ensure development within the NWRL corridor is consistent with the proposals set out in the NWRL Corridor Strategy and precinct Structure Plans.	Not Applicable to LGA		
6 L	OCAL PLAN MAK	ING			
6.1	Approval and Referral Requirements	The objective of this direction is to ensure that LEP provisions encourage the efficient and appropriate assessment of development.	Consistent. Nothing in this Planning Proposal is contrary to the objectives of the Ministerial Direction.		
6.2	Reserving Land for Public Purposes	The objectives of this direction are: (a) to facilitate the provision of public services and facilities by reserving land for public purposes, and (b) to facilitate the removal of reservations of land for public purposes where the land is no longer required for acquisition.	Consistent. Nothing in this Planning Proposal is contrary to the objectives of the Ministerial Direction.		
6.3	Site Specific Provisions	The objective of this direction is to discourage unnecessarily restrictive site specific planning controls.	Consistent. The Planning Proposal does not propose to allow a particular development to be carried out on the site.		

Ministerial Direction	Objective of Direction	Consistency and Implication
7 Metropolitan Planni	ng	
7.1 Implementation of A Plan for Growing Sydney	The objective of this direction is to give legal effect to the planning principles; directions; and priorities for subregions, strategic centres and transport gateways contained in A Plan for Growing Sydney.	Not Applicable to LGA

Section C: Environmental, Social and Economic Impact

6 Impact on Threatened Species

The Planning Proposal is supported by a Flora and Fauna Assessment dated September 2015 and an addendum to the Assessment, received by Council on 12 August 2016. The addendum provides further advice regarding the occurrence of *Persoonia pauciflora* and *Calyptorhynchus lathami* within the site. The Assessment identifies that there would be no constraints to the proposed rezoning and subsequent development of the land under the *Environment Protection and Biodiversity Conservation Act 1999* or *Threatened Species Conservation Act 1995*. The Assessment concludes that any impacts of the development will occur in an area that is already substantially ecologically degraded and has low resilience to natural regeneration.

The proponent's Flora and Fauna Assessment and Addendum were reviewed by Council's Ecologist and the NSW Office of Environment and Heritage (OEH) and were found to be satisfactory. OEH noted that threatened species assessments under the EP&A Act will be required at the development application stage.

7 Environmental Impact

Flooding

At its nearest point, the site is approximately 150 metres from Black Creek. Council's flood modelling for Black Creek, adopted on 18 November 2015, identifies that a portion of the site is impacted by flooding during a 1 percent Annual Exceedance Probability (AEP) event. The area impacted is limited to land adjoining the south western boundary of the site, as shown in **Figure 3**.

Previous flood assessments carried out in relation to the Huntlee State Significant Site have concluded that the subject property and surrounding land is suitable for rural residential development and that a continuously rising evacuation route is achievable to Wine Country Drive. Additionally, results of previous hydraulic modelling suggest that areas of the floodplain located above 1 percent AEP event flood extent would be classified as either flood storage or flood fringe.

The design approach adopted for flood affected lots within the surrounding Huntlee precinct, which is already zoned R5 Large Lot Residential, has been to designate indicative building areas above the 1 percent AEP line at a subdivision stage. This approach is also feasible to address the reasonably minor impact of flooding within the subject site. It is also noted that proposed Lot 105, being the lot most likely to be flood

affected, already contains a large bed and breakfast establishment. A flood free evacuation route currently exists from the subject site to Wine Country Drive.

Black Creek Stage 2 Flood Data - 1443 Wine Country Drive, ROTHBURY NSW 2320 Coordinate System: Date Produced: nearmap ? Designed By : 2016 8cm Imagery Copyright: Nearmaps (2016) 1:4,000 Reference: CESSNOCK

Figure 3: Impact of 1 Percent AEP Flood Event

Planning Proposal – 1443 Wine Country Drive, Rothbury

File No. 18/2015/7/1

Bushfire Risk

The Planning Proposal is supported by a Bushfire Threat Assessment dated November 2015. The Bushfire Threat Assessment concludes that future residential development of the site is capable of meeting the aims and objectives of the NSW Rural Fire Service document, 'Planning for Bush Fire Protection 2006'. Consultation has occurred with the NSW Rural Fire Service (RFS). The RFS has advised that it has no objections to the planning proposal.

8 Social and Economic Impacts

Social and economic benefits of the Planning Proposal include:

- Short term construction employment for construction of the development; and
- Provision of additional housing stock to meet supply specified in LHRS.

The Planning Proposal is not of a scale that will create any significant adverse social impacts.

Section D: State and Commonwealth Interests

9 Adequate Public Infrastructure

Servicing

The site currently contains a number of buildings, including a large bed and breakfast establishment and detached cottage, both of which are connected to the reticulated electricity and telecommunication service. Options for servicing the site with water and sewer are presently limited to rainwater tanks and on-site wastewater management systems. Council's Development Control Plan 2010 does not specifically require subdivisions located beyond two kilometres of serviced urban areas to be connected to a reticulated water and sewer service.

Availability of reticulated water and sewer at the site will be largely dependent upon the timing of Stage 1 of the adjacent Huntlee development, which is expected to be connected to a reticulated service constructed by Huntlee Water. Should Council support the Planning Proposal, the proponent will be required to address site servicing in consultation with both Hunter Water Corporation and Huntlee Water to determine the most appropriate means by which to service the site with regard to the timing of any future subdivision.

Access and Traffic

Access to the site is currently achieved via a right-of-carriageway through the adjacent allotment to Wine Country Drive. The right-of-carriageway is 6 metres wide. The road network surrounding the site is expected to be upgraded as a component of Stage 1 of the Huntlee development, including the construction of a new road to the immediate east of the site. In consideration of Council's current development standards regarding required road reserve widths, subdivision of the site will be limited until such time as the surrounding Huntlee development is constructed.

Traffic relating to any future subdivision of the site is not expected to generate impacts that would warrant further upgrades of the broader road network, other than those already proposed as part of the wider Huntlee development.

Planning Proposal – 1443 Wine Country Drive, Rothbury

File No. 18/2015/7/1

Consultation has occurred with NSW Roads and Maritime Services (RMS) in relation to the Planning Proposal. RMS has raised no objection to the Proposal on the basis that the land is intended to be serviced with utility connections and local road access provided via the Huntlee internal road network approved within the Huntlee Stage 1 application.

Developer Contributions

The adjacent Huntlee development is subject to a Planning Agreement made pursuant to Section 93F of the *Environmental Planning and Assessment Act 1979*. The Agreement relates to the payment of developer contributions. It is considered that future development in the subject site will also increase demand for community amenities and public services and an equivalent mechanism for collecting developer contributions is required.

Considerable discussion has occurred between Council and the proponent regarding developer contributions. The discussion has resulted in the proponent submitting a draft Planning Agreement in respect of developer contributions that is equivalent to that provided by Huntlee.

10 Consultation with State and Commonwealth Authorities

Consultation occurred with the following agencies in accordance with the Gateway determination:

NSW Aboriginal Land Council

The Planning Proposal was referred to Mindaribba Local Aboriginal Land Council (LALC) by the NSW Aboriginal Land Council.

Mindaribba LALC initially advised on 13 September 2016 that the Proposal should be supported by an Aboriginal Cultural Heritage Assessment performed by a qualified Archaeologist and in accordance with the NSW Office of Environment and Heritage (OEH) Due Diligence Guidelines. However, Mindaribba's advice was altered on 6 December 2016 due to further clarification issued by OEH regarding Aboriginal Cultural Heritage.

On 6 December 2016, Mindaribba LALC advised that no further assessment was required at the rezoning phase. However, noted that any initial ground disturbance requires monitoring by qualified sites' officers for possible exposed archaeological items.

NSW Office of Environment and Heritage (OEH)

Advice provided on 9 September 2016 raised no objection to the Planning Proposal and supported the recommendations of the Flora and Fauna Report, including Addendum 2. Addendum 2 provided further advice regarding the occurrence of *Persoonia pauciflora* and *Calyptorhynchus lathami* within the site.

OEH noted that threatened species assessments under the EP&A Act will be required at the development application stage and also provided general advice regarding the assessment of Aboriginal cultural heritage.

On 1 December 2017, OEH provided additional clarification regarding Aboriginal cultural heritage. OEH advised that no further Aboriginal cultural heritage assessment is required at the rezoning phase, but recommended that Aboriginal

Planning Proposal – 1443 Wine Country Drive, Rothbury

File No. 18/2015/7/1

cultural heritage matters continue to be considered as the proposal progresses to the development application stage.

NSW Rural Fire Service (RFS)

RFS provided advice on 5 July 2016. RFS raised no objection to the Planning Proposal, subject to a requirement that the future subdivision of the land complies with Planning for Bush Fire Protection 2006.

<u>Transport for NSW – Roads and Maritime Services (RMS)</u>

RMS provided advice on 8 July 2016. RMS raised no objection to the Planning Proposal and amendment to the LEP 2011. RMS noted that the subject land is intended to be serviced with utility connections and local road access provided via the Huntlee internal road network approved within the Huntlee Stage 1 Application.

NSW Mine Subsidence Board (MSB)

MSB provided advice on 22 June 2016. MSB advised that the subject land is not within a proclaimed Mine Subsidence District and is not subject to any building restrictions imposed by the MSB. MSB noted that the provisions of the *Mine Subsidence Compensation Act 1961* cover any improvement erected on this land.

A copy of each agency response is included in **Appendix 4** to this Planning Proposal.

PART 4: MAPPING

The following maps are required to be amended to achieve the intent of the Planning Proposal:

Land Zone Map – amend Land Zoning Map Sheet 1720_COM_LZN_005_080_20150527 as it relates to Lot 11 DP 1105639 to R5 Large Lot Residential.

Lot Size Map – amend Lot Size Map Sheet 1720_COM_LSZ_005_080_20150527 as it relates to Lot 11 DP 1105639 to apply a minimum lot size of 2,000m².

Urban Release Area Map – amend Urban Release Area Map Sheet 1720_COM_URA_005_080_20150527 as it relates to Lot 11 DP 1105639 to identify the site as an urban release area.

PART 5: COMMUNITY CONSULTATION

The Planning Proposal and Planning Agreement were exhibited concurrently between 15 March and 12 April 2017, being 28 days in accordance with the requirements of Section 25D of the *Environmental Planning and Assessment Regulation 2000*, regarding public notice of planning agreements.

No submissions were received.

Exhibition of the Planning Proposal included:

- Notification in the Cessnock Advertiser, which is a locally circulated newspaper;
- Hard copy display at Council's Administration Building (Help & Information Centre);
 and Cessnock and Kurri Kurri Public Library; and
- Web based notification on Council's website at www.cessnock.nsw.gov.au

PART 6: PROJECT TIMELINE

The Project Timeline will assist with tracking the progress of the Planning Proposal through the various stages of consultation and approval. It is estimated that the proposed amendment to the Cessnock Local Environmental Plan 2011 will be completed by March 2017.

PROJECT TIMELINE

	Apr 2016	May 2016	Jun 2016	Mar 2017	Mar 2017	April 2017	April 2017
STAGE 1 Submit to DoP&E – Gateway Panel consider Planning Proposal							
STAGE 2 Receive Gateway Determination							
STAGE 3 Preparation of documentation for Public Exhibition							
STAGE 4 Public Exhibition							
STAGE 5 Review/consideration of submission received							
STAGE 6 Report to Council							
STAGE 7 Forward Planning Proposal to DoP&E with request the amendment be made							

Appendix 1: Council Report and Minutes

Minutes from the Meeting of Council held on 16 March 2016

PLANNING AND ENVIRONMENT NO. PE15/2016

SUBJECT: 18/2015/7: PLANNING PROPOSAL - 1443 WINE COUNTRY DRIVE

ROTHBURY

MOTION Councillor Wrightson Seconded: Councillor Doherty Moved: 1613

RESOLVED

- That Council request a Gateway determination for the Planning Proposal from the Department of Planning and Environment pursuant to the Environmental Planning and Assessment Act 1979.
- 2. That Council request authorisation to exercise the functions of the Minister for Planning under section 59 of the Environmental Planning and Assessment Act 1979 to make the Local Environmental Plan.
- That Council undertake consultation with public authorities and the community 3. as determined by the Department of Planning and Environment Gateway determination.
- That Council receive a report back on the Planning Proposal if unresolved 4. written objections are received during the consultation with the Community; otherwise forward the Planning Proposal to the Department of Planning and Environment requesting that the plan be made.
- 5. That Council support in principal the applicant's 'Heads of Agreement' to enter into a draft Planning Agreement in respect of developer contributions and place the draft Agreement on public exhibition with the Planning Proposal.
- 6. That the draft Voluntary Planning Agreement be reported back to Council following community consultation.

FOR **AGAINST** Councillor Gibson Councillor Ryan Councillor Doherty Councillor Wrightson Councillor Stapleford Councillor Hawkins Councillor Smith Councillor Campbell Councillor Pynsent Total (1)

Total (8)

CARRIED

This is page 24 of the Minutes of the Ordinary Cou April 2016	ncil Meeting held on 16 March 2016 confirmed on 6

Report from the Meeting of Council held on 16 March 2016

Report To Ordinary Meeting of Council - 16 March 2016

Planning and Environment Report No. PE15/2016 Planning and Environment



SUBJECT: 18/2015/7: PLANNING PROPOSAL - 1443 WINE COUNTRY

DRIVE ROTHBURY

RESPONSIBLE OFFICER: Strategic Land Use Planning Manager - Martin Johnson

APPLICATION NUMBER:	18/2015/7
PROPOSAL:	Planning Proposal – 1443 Wine Country Drive Rothbury
PROPERTY DESCRIPTION:	Lot 11 DP 1105639
PROPERTY ADDRESS:	1443 Wine Country Drive Rothbury
ZONE: (CURRENT)	RU2 Rural Landscape Zone
ZONE (PROPOSED)	R5 Large Lot Residential Zone
OWNER:	Mr PD Vizzard
PROPONENT:	HDB Town Planning and Design

SUMMARY

The purpose of this Report is to allow consideration of a Planning Proposal to rezone Lot 11 DP 1105639, known as 1443 Wine Country Drive Rothbury (the 'subject site'), from RU2 Rural Landscape Zone to R5 Large Lot Residential Zone and amend the minimum lot size of the site from 40 hectares to 2,000m². The Planning Proposal will ensure that the zoning of the subject site reflects the desired future character of land in the immediate area, which was rezoned R5 Large Lot Residential as a component of the Huntlee New Town ('Huntlee') State Significant Development.

RECOMMENDATION

- That Council request a Gateway determination for the Planning Proposal from the Department of Planning and Environment pursuant to the Environmental Planning and Assessment Act 1979.
- That Council request authorisation to exercise the functions of the Minister for Planning under section 59 of the Environmental Planning and Assessment Act 1979 to make the Local Environmental Plan.
- That Council undertake consultation with public authorities and the community as determined by the Department of Planning and Environment Gateway determination.
- 4. That Council receive a report back on the Planning Proposal if unresolved written objections are received during the consultation with the Community; otherwise forward the Planning Proposal to the Department of Planning and Environment requesting that the plan be made.

This is Page 129 of the Agenda of the Ordinary Council Meeting of the Cessnock City Council to be held on 16 March 2016

Planning and Environment



- That Council support in principal the applicant's 'Heads of Agreement' to enter into a draft Planning Agreement in respect of developer contributions and place the draft Agreement on public exhibition with the Planning Proposal.
- That the draft Voluntary Planning Agreement be reported back to Council following community consultation.

Chronology

Date Brief Description		
11 November 2015	Planning Proposal lodged with Council.	
26 February 2016	Proponent submits a 'Heads of Agreement' in relation to developer contributions.	

BACKGROUND

The Planning Proposal was lodged with Council on 11 November 2015 and relates to Lot 11 DP 1105639, known as 1443 Wine Country Drive Rothbury (the 'subject site'). The site was previously zoned 1(a) Rural 'A' Zone under the Cessnock Local Environmental Plan (LEP) 1989 before conversion to RU2 Rural Landscape Zone under the LEP 2011.

Approximately 80 hectares of land surrounding the subject site was rezoned from 1(a) Rural 'A' Zone to R5 Large Lot Residential Zone in 2009 as a component of the Huntlee State Significant Development. The R5 zoned land surrounding the subject site is expected to provide for approximately 120 rural residential allotments as part of Stage 1 of the Huntlee development. The Huntlee allotments will be serviced with electricity, telecommunications and reticulated water and sewer and are subject to a Planning Agreement requiring the payment of developer contributions in respect of proposed community infrastructure in the greater Huntlee area.

The subject site was not included by the State Government in the rezoning of the adjoining Huntlee land and is now encircled by land zoned R5 Large Lot Residential. The proponent has advised that the land owner had assumed the site would be included in the wider Huntlee rezoning, given its proximity to the development; however, this did not eventuate. As such, the subject land remains an isolated and significantly undersized parcel of rural zoned land.

PROPOSAL

The Site

The subject site is a significantly undersized rural allotment, being only 2.05 hectares in area, where the minimum lot size is 40 hectares. The site contains a number of buildings, including a large bed and breakfast establishment, detached cottage and associated farm structures. The southern extent of the site is vegetated with trees, predominantly regrowth Casuarina Woodland, and the property generally falls to the south west. The current zoning of the site and surrounds are identified in **Figure 1**.

Report To Ordinary Meeting of Council - 16 March 2016

Planning and Environment Report No. PE15/2016



Planning and Environment

It is considered that the agricultural viability of the property is severely limited, given the property's size, existing land uses occurring on site, such as a large bed and breakfast establishment, and proximity to other land zoned for rural residential purposes.

Indicative Subdivision

The Planning Proposal will enable the site to be subdivided into large lot residential parcels, consistent with the subdivision proposal for the adjoining Huntlee land. An indicative subdivision has been supplied by the proponent together with the Planning Proposal demonstrating how the land could be subdivided into eight rural residential allotments, should the Proposal be supported by Council. Each allotment would have an area greater than 2,000m². The indicative subdivision layout is shown in **Figure 2**.

Planning and Environment Report No. PE15/2016 Planning and Environment



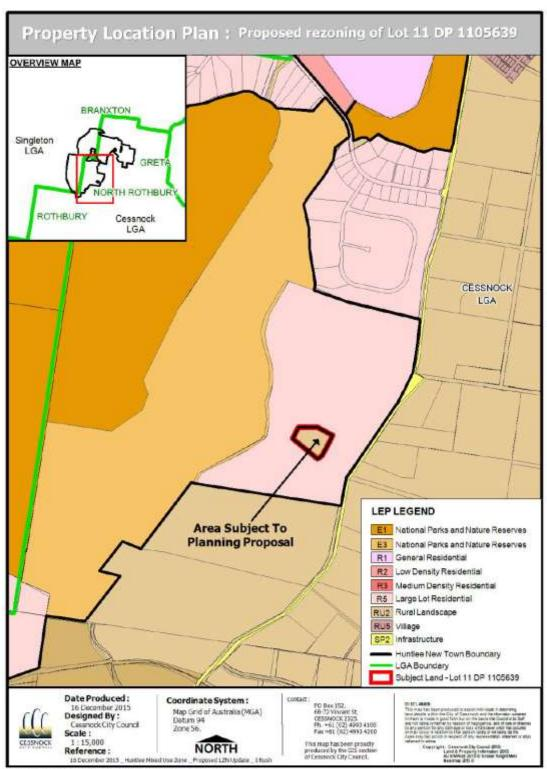


Figure 1: Land Subject to Planning Proposal

This is Page 132 of the Agenda of the Ordinary Council Meeting of the Cessnock City Council to be held on 16 March 2016

Planning and Environment Report No. PE15/2016 Planning and Environment





Figure 2: Indicative Subdivision Layout

Strategic Context

The Branxton-Huntlee area is specifically identified for major urban release in the Lower Hunter Regional Strategy. The area is forecast to provide for up to 7,200 dwellings and is already largely zoned for that purpose. While the Planning Proposal will not significantly increase the supply of large lot residential land, it will assist in bringing about the objective of the Lower Hunter Regional Strategy regarding the provision of new lots for residential development in the greater Branxton-Huntlee area.

Council's City Wide Settlement Strategy supports opportunities for infill small area rezonings for the purpose of rural residential development. The role of rural residential development in the adopted settlement hierarchy is to support the growth of villages and urban centres and to provide some limited additional lifestyle choice. It is considered that the Proposal will support the growth of Huntlee Urban Centre by providing additional lots for housing and additional population.

Flora and Fauna

The Planning Proposal is supported by a Flora and Fauna Assessment dated September 2015. The Assessment identifies that there would be no constraints to the proposed rezoning and subsequent development of the land under the Environment Protection and Biodiversity Conservation Act 1999 or Threatened Species Conservation Act 1995. The Assessment concludes that any impacts of the development will occur in an area that is already substantially ecologically degraded and has low resilience to natural regeneration.

CESSNOCK

Planning and Environment

The Flora and Fauna Assessment has been reviewed and it is considered that a revised Assessment should be submitted that thoroughly addresses the potential for the site to be habitat for persoonia pauciflora (North Rothbury Persoonia) and potential foraging habitat for Glossy Black Cockatoo. Both species are known to occur in the area, with the North Rothbury Persoonia listed in the Environment Protection and Biodiversity Conservation Act 1999 as being critically endangered.

Should Council support the Planning Proposal, the proponent will be requested to submit a revised Flora and Fauna Assessment addressing the matters raised above. Consultation will also occur with the NSW Office of Environment and Heritage in relation to the Planning Proposal and the revised Flora and Fauna Assessment.

Flooding

At its nearest point, the site is approximately 150 metres from Black Creek. Council's flood modelling for Black Creek, adopted on 18 November 2015, identifies that a minor portion of the site is impacted by flooding during a 1 percent Annual Exceedance Probability (AEP) event. The area impacted is limited to land adjoining the south western boundary of the site, as shown in **Figure 3**.

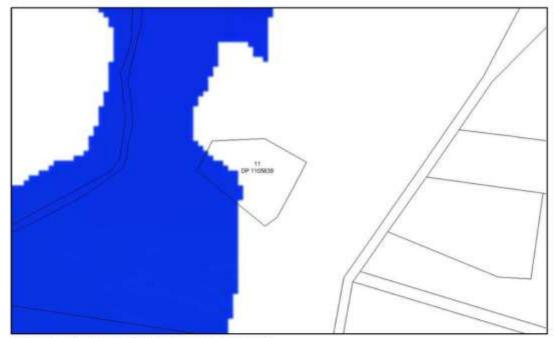


Figure 3: Impact of 1 Percent AEP Flood Event

Previous flood assessments carried out in relation to the Huntlee State Significant Site have concluded that the subject property and surrounding land is suitable for rural residential development and that a continuously rising evacuation route is achievable to Wine Country Drive. Additionally, results of previous hydraulic modelling suggest that areas of the floodplain located above 1 percent AEP event flood extent would be classified as either flood storage or flood fringe.



Planning and Environment

The design approach adopted for flood affected lots within the surrounding Huntlee precinct, which is already zoned R5 Large Lot Residential, has been to designate indicative building areas above the 1 percent AEP line at a subdivision stage. This approach is also feasible to address the reasonably minor impact of flooding within the subject site. It is also noted that proposed Lot 105, being the lot most likely to be flood affected, already contains a large bed and breakfast establishment. A flood free evacuation route currently exists from the subject site to Wine Country Drive.

Mine Subsidence

The site is not within a mine subsidence district and previous environmental studies have identified that the land is not undermined.

Servicing

The site currently contains a number of buildings, including a large bed and breakfast establishment and detached cottage, both of which are connected to reticulated electricity and telecommunications. Options for servicing the site with water and sewer are presently limited to rainwater tanks and on-site wastewater management systems. It is noted that Council's Development Control Plan 2010 does not specifically require subdivisions located beyond two kilometres of serviced urban areas to be connected to a reticulated water and sewer service.

Availability of reticulated water and sewer at the site will be largely dependent upon the timing of Stage 1 of the adjacent Huntlee development, which is expected to be connected to a reticulated service constructed by Huntlee Water. Should Council support the Planning Proposal, the proponent will be required to address site servicing in consultation with both Hunter Water Corporation and Huntlee Water to determine the most appropriate means by which to service the site with regard to the timing of any future subdivision.


Access and Traffic

Access to the site is currently achieved via a right-of-carriageway through the adjacent allotment to Wine Country Drive. The right-of-carriageway is 6 metres wide. The road network surrounding the site is expected to be upgraded as a component of Stage 1 of the Huntlee development, including the construction of a new road to the immediate east of the site. In consideration of Council's current development standards regarding public road reserve widths, the site's subdivision potential is limited until such time as the surrounding Huntlee development is constructed.

Traffic relating to any future subdivision of the site is not expected to generate impacts that would warrant further upgrades of the broader road network, other than those already proposed as part of the wider Huntlee development.

Bushfire Risk

The Planning Proposal is supported by a Bushfire Threat Assessment dated November 2015. The Bushfire Threat Assessment concludes that future residential development of the site is capable of meeting the aims and objectives of the NSW Rural Fire Service document, 'Planning for Bush Fire Protection 2006'. Notwithstanding, should Council support the





Planning Proposal, separate consultation will be recommended with the NSW Rural Fire Service.

Developer Contributions

The adjacent Huntlee development is subject to a Planning Agreement made pursuant to Section 93F of the *Environmental Planning and Assessment Act 1979*. The Agreement relates to the payment of developer contributions. It is considered that future development in the subject site will also increase demand for community amenities and public services and an equivalent mechanism for collecting developer contributions is required.

Considerable discussion has occurred between Council's Strategic Land Use Planning staff and the proponent regarding developer contributions. The discussion has resulted in the proponent submitting a 'Heads of Agreement' that will inform the drafting of a Voluntary Planning Agreement. The Heads of Agreement is provided as **Enclosure 2**.

It is recommended that Council support in principal the applicant's Heads of Agreement and that the resulting draft Planning Agreement be reported back to Council following community consultation.

OPTIONS

- Council resolve to support the recommendations of this Report and submit a planning proposal to the Department of Planning and Environment for a Gateway determination. This is the recommended option.
- Request changes to the Planning Proposal. This option will delay the proposed amendments.

3.	Not support the recommendation of this Report for the following reasons:

	(To be provided by Council).

CONSULTATION

Formal consultation with selected statutory agencies, including with the wider community, will be undertaken as directed by the Gateway determination.

Should Council support the Planning Proposal, consultation will be recommended with the following statutory authorities and agencies:

- Office of Environment and Heritage;
- Hunter Water Corporation;
- Huntlee Water;
- NSW Aboriginal Land Council;
- NSW Rural Fire Services;
- NSW Trade and Investment Minerals and Petroleum;
- NSW Trade and Investment Agriculture;

This is Page 136 of the Agenda of the Ordinary Council Meeting of the Cessnock City Council to be held on 16 March 2016

Planning and Environment

Report No. PE15/2016

Planning and Environment



- Ausgrid;
- Telstra; and
- any others specified in the determination.

In addition, consultation has occurred with Council's Ecologist in relation to the Planning Proposal. This consultation resulted in a recommendation that a revised Flora and Fauna Assessment should be submitted that thoroughly addresses the potential for the site to be habitat for *Persoonia Pauciflora* (North Rothbury Persoonia) and potential foraging habitat for Glossy Black Cockatoo.

STRATEGIC LINKS

a. Delivery Program

A Sustainable and Healthy Environment: Objective 3.1, Protecting and Enhancing the Natural Environment and the Rural Character of the Area.

b. Other Plans

The Planning Proposal is considered to be consistent with relevant State Environmental Planning Policies and Section 117 Ministerial Directions.

IMPLICATIONS

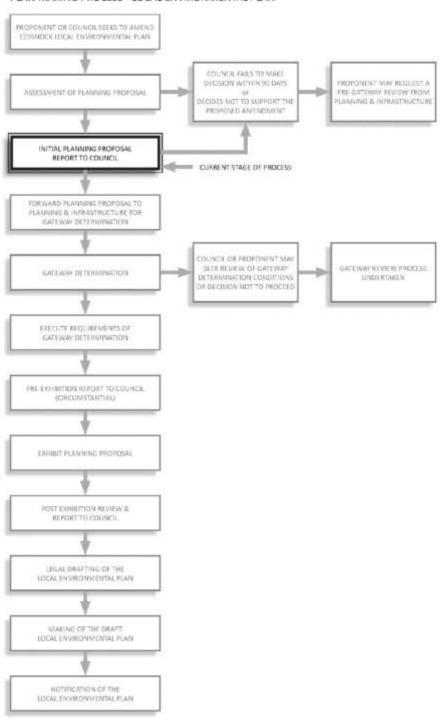
a. Policy and Procedural Implications

The current status of the planning proposal is identified in the following process.

Planning and Environment Report No. PE15/2016 Planning and Environment



PLAN MAKING PROCESS - LOCAL ENVIRONMENTAL PLAN



This is Page 138 of the Agenda of the Ordinary Council Meeting of the Cessnock City Council to be held on 16 March 2016

Planning and Environment Report No. PE15/2016 Planning and Environment



b. Financial Implications

The finalisation of the Planning Proposal will be met through rezoning fees. This Planning Proposal is considered to be a Category A rezoning application and attracts a phase 1 fee of \$5,305.00.

c. Legislative Implications

The process underway to develop and finalise the Planning Proposal is consistent with Council's statutory responsibilities under the Environmental Planning and Assessment Act 1979.

d. Risk Implications

It is considered that there are minimal risk implications arising from the recommendation of this Report.

e. Other Implications

Nil

CONCLUSION

The subject site is encircled by land zoned R5 Large Lot Residential. The agricultural viability of the site is severely limited, given the property's size, existing land uses occurring on site, and proximity to other land zoned for rural residential purposes. The Planning Proposal will ensure that the zoning of the subject site reflects the desired future character of land in the immediate area, while rectifying an anomaly whereby the subject land has retained a rural zoning while land surrounding the site was rezoned rural residential as a component of the Huntlee New Town State Significant Site.

Should Council determine to support the recommendation of this Report, a planning proposal will be forwarded to the Department of Planning and Environment for a Gateway determination. The Gateway determination will contain conditions that will need to be satisfied before exhibition can commence. A further report in relation to the Planning Proposal will be presented to Council following public exhibition, if unresolved objections are received, advising of the outcomes of the public consultation. The draft Voluntary Planning Agreement, relating to developer contributions, will be exhibited concurrently with the Planning Proposal and reported back to Council for endorsement following community consultation.

ENCLOSURES

- 1 Planning Proposal 1443 Wine Country Drive Rothbury
- 2 Heads of Agreement

Appendix 2: Heads of Agreement

Report PE15/2016 - 18/2015/7: Planning Proposal - 1443 Wine Country Drive Rothbury

Enclosure 2



PO Box 40, Maittand NSW 2320 1st Floor, 44 Church Street Mattand NSW 2320

ABN: 35 078 017 508

T (02) 4933 6682 F (02) 4933 6683 W hdb.com.au

File Ref: 14/052

25 February 2016

The General Manager Cessnock City Council PO Box 152 CESSNOCK NSW 2325

Attention: Mr. lain Rush

Subject: Letter of Offer - 1443 Wine Country Drive


I refer to our previous discussions with Council in respect to the need for a Voluntary Planning Agreement to be entered into as part of the consideration of the planning proposal seeking to rezone 1443 Wine Country Drive.

Our clients site has been excluded and isolated by the approvals granted in respect to Huntlee. The subject site falls within the 80ha of land set aside for large lot residential development approved under Stage 1. While not constituting part of Huntlee the exclusion of the subject site does not appear to rely on any planning logic and hence the planning proposal referred to above seeks to redress this "anomaly".

In seeking to correct this anomaly it has been conveyed to our client that there is a need to put in place an agreement to ensure that a "fair" contribution is made towards the facilities proposed at Huntlee. From discussions with Council it is understood that the fair contribution has been calculated as \$10,240.91 per lot.

This letter is therefore intended to represent our client's voluntary offer to enter into an agreement with Council commensurate with the above figure, as calculated by Council.

This offer is made subject to the following General Terms of the Agreement (see over the page)







GENERAL TERMS OF AGREEMENT

Parties	Cessnock City Council hereby referred to as Council; and the proponents being	
Parses	Pater Vizzard and Judy Lyn hereby referred to as Landowner(s)	
Background	The Landowner(s) are seeking to rezone their land to address the anomaly the was caused by the approval and rezoning of Huntlee.	
	The Landowner(s) have lodged a Planning Proposal, with the Council seeking amendments to the Cesanock Local Environmental Plan 2011. The proposal as it stands would allow for approximately 8 lots to be created subject to approval of Council.	
	The Landowner(s) offer to enter into a planning agreement (the Agreement) with Council to make Development Contributions on the terms set out below.	
Planning agreement under the Act	This Agreement will be a planning agreement within the meaning of section 93F of the Act.	
Application of the Agreement	This Agreement will apply to:	
	The Land; and	
	The Development	
Operation of the Agreement	The Agreement will commence from the date the Agreement is signed by the Parties, following approval of the amendment to Cessnock LEP 2011.	
Development Contributions	Developer contributions are to be made consistent with the attached Table (Appendix 1) subject to final negotiation with Council and the exemptions provided for below. Contributions will be index annually consistent with CPI increases.	
Exemptions	The existing lot will be considered as a "credit" and a contribution would not be payable for this lot.	
Application of sections 94, 94A and 94EF of the Act	The Agreement will exclude the application of sections 94, 94A and 94EF of the Act to the Development, in the manner determined by the Parties acting reasonably and taking into consideration of the Development Contributions to be made under the Agreement.	
Registration of the Agreement	The Landowners will do all things reasonably necessary to enable the Council to register the Agreement after Gateway Determination under section 93H of the A	
Costs	Costs incurred by Council will be considered as an administrative cost of the Agreement and shall be incorporated as so. The extent of cost to the Agreement will be limited to a maximum of \$3,500 representing approximately 5% of the total value of the contributions. The Landowners would be responsible for their own costs.	

Having regard to the contribution required by Council (\$10,240.91/lot) and the legal costs (\$500/lot) this offer proposed a contribution of \$10,740.91 per lot.

It is understood that these are general terms for the purpose of this letter and will be subject to finalisation as part of the negotiation of the voluntary planning agreement.

This Letter of Offer is provided for your consideration in support of the proposal to rezone 1443 Wine Country Drive. Subject to Council's consideration I look forward to discussing this matter with you further.

Yours sincerely HDB Town Planning & Design

Mathew Egan Principal Town Planner

Enc: Proposed Schedule of Contributions

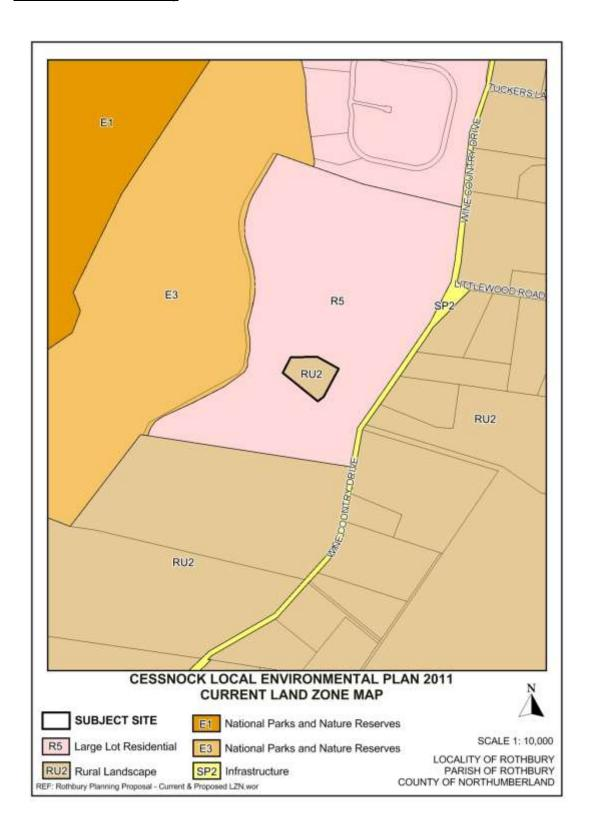


Calculation of Developer Contributions per Lot as at 28 January 2016

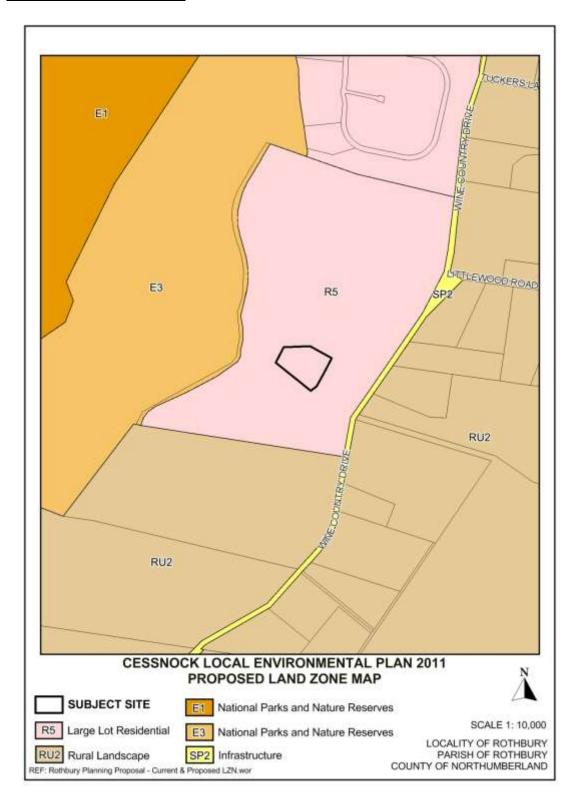
	Monetary Contribution	Contribution per Lot	WIK	Contribution per Lot	Total Contribution per Lot - Huntlee	Total Contribution per Lot - 1443 WCD Rothbury
Community Building	NA		\$1,289,062.50	\$549.71	\$549.71	\$549.71
Community Hub - Library / Youth Centre / Neighbourhood Centre	\$5,625,468.75	\$2,398.92			\$2,398.92	\$2,398.92
Branxton Cemetery Columbarium Wali	\$16,500.00	\$7.04			\$7.04	NA
District Sports Fields			\$3,552,243.75	\$1,514.82	\$1,514.82	\$1,514.82
Core Riparian Zones			\$2,324,231.25	\$991.14	\$991.14	NA
District Parks	102-		\$5,340,972.66	\$2,277.60	\$2,277.60	\$2,277.60
Local Parks		0.72	\$3,591,740.63	\$1,531.66	\$1,531.66	\$1,531.66
Town Centre Urban Squares			\$1,378,265.63	\$587.75	\$587.75	NA
General Public Open Space			\$8,438,427.94	\$3,598.48	\$3,598.48	NA
Public Open Space Maintenance			\$3,196,875.00	\$1,363.27	\$1,363.27	NA
Contribution to Regional Recreational Facilities	\$1,031,250.00	\$439.77			\$439.77	\$439.77
Regional Sports Fields	\$2,346,700.13	\$1,000.73			\$1,000.73	\$1,000.73
Upgrade to Streets within North Rothbury by Council	\$825,000.00	\$351.81			\$351.81	NA
Childcare / Government Pre- schools			\$1,237,500.00	\$527.72	\$527.72	\$527.72
Administrive Cost	\$3,500.00	\$500.00			N/A	\$500.00
		Tot	tal Monetary Con	Total Monetary Contribution per Lot	\$17,140.40	\$10,740.91

Appendix 3: Mapping Amendments

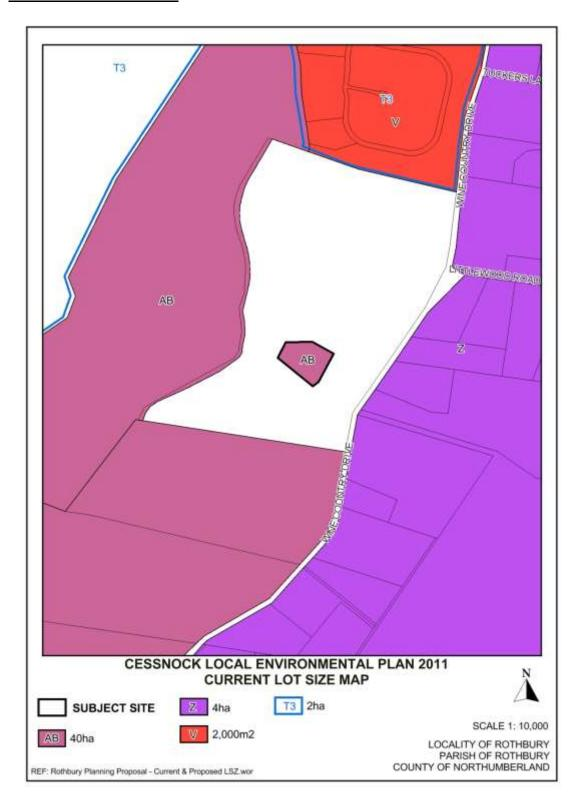
Current Land Use Zoning



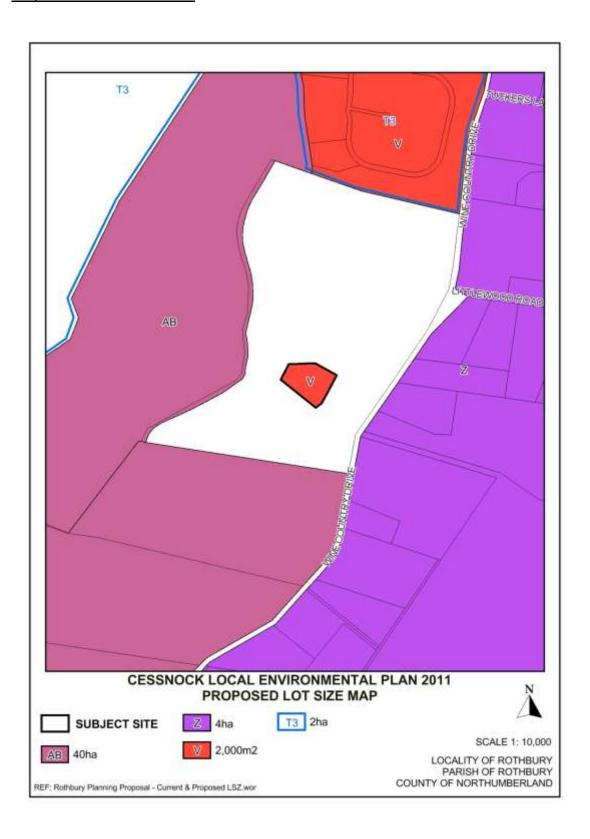
Proposed Land Use Zoning



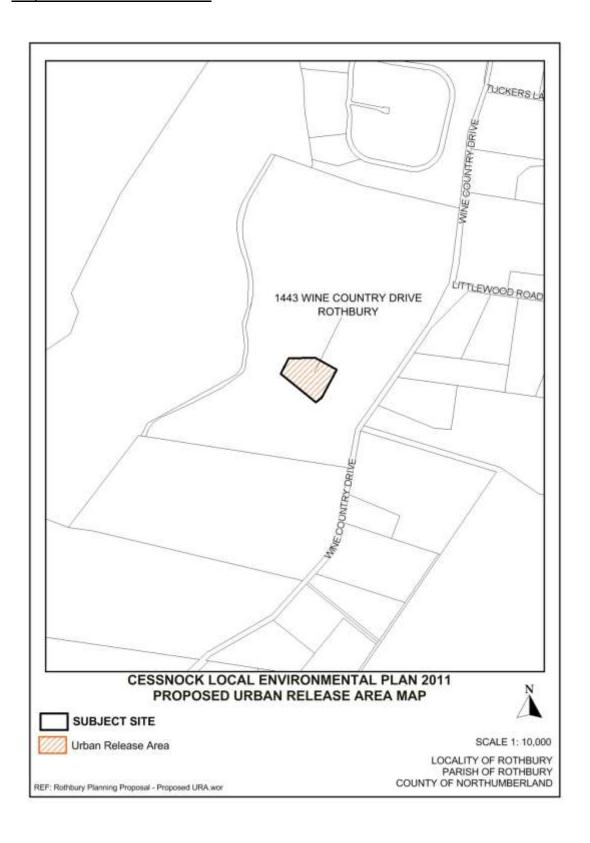
Current Minimum Lot Size



Proposed Minimum Lot Size



Proposed Urban Release Area



Appendix 4: Agency Consultation Responses

NSW Aboriginal Land Council

The Planning Proposal was referred to Mindaribba Local Aboriginal Land Council (LALC) by the NSW Aboriginal Land Council.

Mindaribba LALC initially advised on 13 September 2016 that the Proposal should be supported by an Aboriginal Cultural Heritage Assessment performed by a qualified Archaeologist and in accordance with the NSW Office of Environment and Heritage (OEH) Due Diligence Guidelines. However, Mindaribba's advice was altered on 6 December 2016 due to further clarification issued by OEH regarding Aboriginal Cultural Heritage.

On 6 December 2016, Mindaribba LALC advised that no further assessment was required at the rezoning phase. However, noted that any initial ground disturbance requires monitoring by qualified sites' officers for possible exposed archaeological items.

From: Steve Brereton <SteveB@mindaribbalalc.org>

Sent: Tuesday, 6 December 2016 3:32 PM

Subject: RE: 18 2015 7 _ Planning Proposal - 1443 Wine Country Drive Rothbury _ Referral

to Mindaribbla LALC_Rush

Hi lain,

I, as the Mindaribba LALC Cultural Heritage Office agree with the OEH's statement "no further assessment is required at this stage". But, as is taking place in the Huntlee development at present, any initial ground disturbance requires monitoring by qualified sites officers for possible exposed archaeological items.

Regards Steve

Stephen Brereton Culture and Heritage Officer Mindaribba Local Aboriginal Land Council Office: 4015 7000

Mobile: 0419 412 186

Email: steveB@mindaribbalalc.org

NSW Office of Environment and Heritage (OEH)

Advice provided on 9 September 2016 raised no objection to the Planning Proposal and supported the recommendations of the Flora and Fauna Report, including Addendum 2. Addendum 2 provided further advice regarding the occurrence of *Persoonia pauciflora* and *Calyptorhynchus lathami* within the site.

OEH noted that threatened species assessments under the EP&A Act will be required at the development application stage and also provided general advice regarding the assessment of Aboriginal cultural heritage.

On 1 December 2017, OEH provided additional clarification regarding Aboriginal cultural heritage. OEH advised that no further Aboriginal cultural heritage assessment is required at the rezoning phase, but recommended that Aboriginal cultural heritage matters continue to be considered as the proposal progresses to the development application stage.

From: Anne Browett < Anne.Browett@environment.nsw.gov.au>

Sent: Thursday, 1 December 2016 9:31 AM
Subject: 1443 Wine Country Dr Planning Proposal

Dear lain

As discussed with OEH Archaeologist, Peter Saad, OEH recommends that for the planning proposal 1443 Wine Country Drive no further Aboriginal cultural heritage assessment is required at this stage. It is recommended that Aboriginal cultural heritage matters continue to be considered as the proposal progresses to the development application stage.

If you have any further questions in relation to this proposal feel free to send me an email or give me a call.

Regards,

Anne

Anne Browett
Conservation Planning Officer
Hunter Central Coast Region
Regional Operations Group
Office of Environment and Heritage
Locked Bag 1002 Dangar NSW 2309
(Level 4/26 Honeysuckle Drive Newcastle)
T. 4927 3160
M. 0472 845 322
W. www.environment.nsw.gov.au

Please note I work part time - Tues. Wed, Thurs.



DOC16/423940-4 18/2015/7/1

> Mr Iain Rush Strategic Land Use Planner Cessnock City Council iain.rush@cessnock.nsw.gov.au

Dear Mr Rush

RE: PLANNING PROPOSAL - LOT 11 DP 1105639, 1443 WINE COUNTRY DRIVE ROTHBURY

I refer to your letter dated 22 August 2016 seeking comment from the Office of Environment and Heritage (OEH) under Section 56(2)(d) of the Environmental Planning and Assessment Act 1979 (EP&A Act) in relation to the above planning proposal.

It is understood that the proposal seeks to rezone 2.05 hectares of land at Rothbury from RU2 Rural Landscape to R5 Large Lot Residential with a minimum lot size of 2,000 square metres. OEH notes that a positive Gateway Determination was issued for the proposal on 27 April 2016.

Given the site's location within the larger Huntlee New Town R5 zoned area and the outcomes of the flora and fauna investigations undertaken on the site, OEH does not object to this rezoning. OEH supports the recommendations of Addendum 2 to the Flora and Fauna Report (Joy Hafey Environmental Consultant, submitted to Council 12 August 2016); in particular locating building envelopes in cleared areas, protecting trees (this should particularly focus on the large eucalypts and other habitat trees remaining on site), removing noxious and environmental weeds, and using boundary fencing which allows native fauna to traverse the site.

Council should note that in the absence of a formal Biodiversity Certification or BioBanking Agreement under Parts 7A and 7AA of the *Threatened Species Conservation Act 1995*, threatened species assessments under the EP&A Act will be required at the development application stage. If the proposed development application is for land that is critical habitat or is likely to significantly affect threatened species, populations or ecological communities or their habitats, a Species Impact Statement will likely be required and OEH will have a concurrence role for the development application.

In addition to the above advice on biodiversity and threatened species, general information on Aboriginal cultural heritage considerations for planning proposals is provided in **Attachment 1**.

Locked Bag 1002 Dangar NSW 2309
Level 4, 26 Honeysuckle Drive Newcastle NSW 2300
rog.hcc@environment.nsw.gov.au
ABN 30 841 387 271
www.environment.nsw.gov.au

If you require any further information regarding this matter please contact Anne Browett, Conservation Planning Officer, on 4927 3160 or anne.browett@environment.nsw.gov.au.

Yours sincerely

9 3EF

RICHARD BATH

Senior Team Leader Planning, Hunter Central Coast Region

Regional Operations

Enclosure: Attachment 1

NSW Rural Fire Service (RFS)

RFS provided advice on 5 July 2016. RFS raised no objection to the Planning Proposal, subject to a requirement that the future subdivision of the land complies with Planning for Bush Fire Protection 2006.





The General Manager Cessnock Council PO Box 152 Cessnock NSW 2325 Your reference Our reference 18/2015/7/1 LEP/0025 DA16062002420

5 July 2016

Attention: Jain Rush

Dear Sir/Madam,

CESSNOCK CITY COUNCIL

2 2 JUL 2016

RECEIVED

Planning Proposal - 1443 Wine Country Drive, Rothbury

Reference is made to Council's correspondence dated 9 June 2016 seeking comments in relation to the above planning proposal which seeks to rezone the land to R5 Large Lot Residential to reflect the zoning of the surrounding land

The New South Wales Rural Fire Service has reviewed the proposal and raises no objections subject to a requirement that the future subdivision of the land complies with *Planning for Bush Fire Protection 2006* This includes, but is not limited to

- > Provision of Asset Protection Zones (APZs) within the proposed lots in accordance with Table A2 4;
- Access to be provided in accordance with the design specifications set out in section 4.1.3, and,
- > Services to be provided in accordance with section 4 1 3

If you have any queries regarding this advice, please contact Jason Maslen on 1300 NSW RFS

Yours sincerely,

Amanda Moylan

Team Leader, Development Assessment and Planning Planning and Environment Services Batemans Bay CESSNOCK CITY COUNCIL

2 7 JUL 2016

SCANNED

Postal address NSW Rural Fire Service Records Management Locked Bag 17 Street address
NSW Rural Fire Service
Planning and Environment Services (East)
42 Lamb Street
GLENDENNING NSW 2761

T 1300 NSW RFS F (02) 8741 5433 E csc@rfs nsw gov au www rfs nsw gov.au

Transport for NSW – Roads and Maritime Services (RMS)

RMS provided advice on 8 July 2016. RMS raised no objection to the Planning Proposal and amendment to the LEP 2011. RMS noted that the subject land is intended to be serviced with utility connections and local road access provided via the Huntlee internal road network approved within the Huntlee Stage 1 Application.



8 July 2016

CR2016/003251 SF2012/009480 KAP

General Manager Cessnock Council PO Box 152 CESSNOCK NSW 22325

Attention lain Rush,

WINE COUNTRY DRIVE (MR220): PLANNING PROPOSAL 2016_CESSN_003_00, PROPOSED LEP AMENDMENT FROM R2 RURAL LANDSCAPE ZONE TO R5 LARGE LOT RESIDENTIAL, LOT 11 DP 1105639, 1443 WINE COUNTRY DRIVE, ROTHBURY

Reference is made to Council's letter dated 9 June 2016, regarding the abovementioned application which was referred to Roads and Maritime Services (Roads and Maritime) for comment.

Roads and Maritime understands that Council has received a Gateway Determination from the Department of Planning and Environment pursuant to Section 56(2)(d) of the Environmental Planning and Assessment Act 1979 in respect of the subject Planning Proposal. The delegate of the Minister for Planning and Environment has directed Council to consult with Roads and Maritime in relation to the Planning Proposal.

It is understood that the proposal seeks to rezone Lot 11 DP 1105639 from RU2 Rural Landscape Zone to R5 Large Lot Residential and to amend the minimum lot size of the site from 40Ha to 2,000sqm. As expressed in Council's referral letter, the rezoning of the site reflects the desired future character of land in the immediate area, which was rezoned R5 as a component of the Huntlee State Significant Development.

Roads and Maritime response

Roads and Maritime has reviewed the information provided, including the Planning Proposal prepared by HDB and dated November 2015, which illustrates a total of eight (8) lots being created from the subject parcel. Roads and Maritime raise no objection to the subject Planning Proposal and amendment to the Cessnock LEP, as the subject lot is intended to be serviced with utility

Roads and Maritime Services

Level 1, 59 Darby Street, Newcastle NSW 2300 | Locked Bag 30, Newcastle NSW 2300 |

www.rms.nsw.gov.au | 13 22 13

connections and local road access provided via the Huntlee internal road network approved within the Huntlee Stage 1 application.

Advice to Council

Roads and Maritime recommends that the following matters should be considered by Council in determining this development:

- · Roads and Maritime has no proposal that requires any part of the property.
- Roads and Maritime would encourage Council to ensure that any application to subdivide the
 subject lot in the future is connected to a local road network within the subdivision of the
 adjoining lot, as illustrated in the Indicative Lot Plan, by HDB within the Planning Proposal
 (Volume 1) dated November 2015. While Roads and Maritime understands that the subject
 Planning Proposal does not assess nor provide consent to a conceptual lot layout, it is
 requested that Council ensure that future intersections with Wine Country Drive resulting from
 new subdivisions are strategically coordinated for the entire Huntlee precinct to manage the
 efficiency and safety of the classified (State) road.

On Council's determination of this matter, please forward a copy of the Notice of Determination to Roads and Maritime for record and / or action purposes. Should you require further information please contact Hunter Land Use on 4924 0688 or by email at development.hunter@rms.nsw.gov.au

Yours sincerely

David Collaguazo

A/ Manager Land Use Assessment

Hunter Region

NSW Mine Subsidence Board (MSB)

MSB provided advice on 22 June 2016. MSB advised that the subject land is not within a proclaimed Mine Subsidence District and is not subject to any building restrictions imposed by the MSB. MSB noted that the provisions of the Mine Subsidence Compensation Act 1961 cover any improvement erected on this land.

in reply please send to

Newcastle FN16-52509S1

Our reference

18/2015/7/1

Your reference

Ian Bullen (02) 4908 4300

CESSNOCK CITY COUNCIL PO BOX 152 CESSNOCK NSW 2325

22 June 2016

Dear Sir or Madam

ENQUIRY NO: TENQ16-14281S1 LOT 11 DP 1105639 NO 1443 WINE COUNTRY DR ROTHBURY

This property is not within a proclaimed Mine Subsidence District and is not subject to any building restrictions imposed by the Mine Subsidence Board.

The provisions of the Mine Subsidence Compensation Act cover any improvement erected on this land.

Yours faithfully

Ian Bullen

Acting District Manager



ABN 87 445 348 918

NEWCASTLE

Ground Floor NSW Government Offices 117 Bull Street PO Box 488G Newcastle 2300 Telephone (02) 4908 4300 Facamile (02) 4929 1032 DX 4322 Newcastle West

PICTON

100 Apple Street Pictor 2571 PO Box 40 Picton 2571 Facurate (02) 4677 2040 DX 26053 Pictor

SINGLETON

The Contral Business Centr Unit 6, 1 Pitt Street Singleton 2330 PO Box 524 Singleton 2330 Telephone (02) 6572 4344 Facumile (02) 6572 4504

WYONG

Surte 3 Feldwin Court 30 Hely Street Wyong 2259 PO Box 157 Wyong 2259 Telephone (02) 4352 1646 Facsimile (02) 4352 1757 DX 7317 Wyong

HEAD OFFICE

PO Box 488G * Newcastle 2300 Telephone (02) 4908 4395 Facaimite (02) 4929 1032



CESSNOCK CITY COUNCIL

_ 3 D JUN-2016 -

RECEIVED

CESSNOCK CITY COUNCIL 3-0 JUN 2016 SCANNED

M 10 (Auto) Nov 2001

Web us vog.wen duesnim.www

24 Hour Free Call 1800 248 083

PEOPLE NEEDS O F PUTTING SERVICE AND THE

Appendix 5: Post Exhibition Report to Council

PLANNING AND ENVIRONMENT

PLANNING AND ENVIRONMENT NO. PE21/2017

SUBJECT: 18/2015/7: PLANNING PROPOSAL - 1443 WINE COUNTRY DRIVE

ROTHBURY

MOTION Moved: Councillor Gray Seconded: Councillor Suvaal 226 RESOLVED 1. That Council endorse the Planning Proposal as an amendment to the Cessnock Local Environmental Plan 2011; and 2. That Council delegate authority to the General Manager to execute the associated Planning Agreement. FOR AGAINST Councillor Olsen Councillor Doherty Councillor Dunn Councillor Stapleford Councillor Suvaal Councillor Fitzgibbon Councillor Gray Councillor Dagg

Councillor Lyons
Councillor Pynsent
Total (12)
Total (0)

CARRIED UNANIMOUSLY

Councillor Burke Councillor Sander

This is page 9 of the Minutes of the June 2017	Ordinary Council	Meeting held on	17 May 2017	confirmed on 7	
Ger	neral Manager			Chairner	SOL

Planning and Environment Report No. PE21/2017 Planning and Environment



SUBJECT: 18/2015/7: PLANNING PROPOSAL - 1443 WINE COUNTRY

DRIVE ROTHBURY

RESPONSIBLE OFFICER: Strategic Land Use Planning Manager - Martin Johnson

APPLICATION NUMBER:	18/2015/7
PROPOSAL:	Rezone Property and Amend Minimum Lot Size
PROPERTY DESCRIPTION:	Lot 11 DP 1105639
PROPERTY ADDRESS:	1443 Wine Country Drive Rothbury
ZONE: (CURRENT)	RU2 Rural Landscape Zone
ZONE (PROPOSED)	R5 Large Lot Residential Zone
OWNER:	Mr PD Vizzard
PROPONENT:	HDB Town Planning and Design

SUMMARY

The purpose of this Report is to advise Council of the outcome of the public exhibition of the Planning Proposal relating to 1443 Wine Country Drive Rothbury and seek Council's endorsement to make the proposed amendment to the Cessnock Local Environmental Plan 2011 (LEP 2011). The Report also seeks Council's endorsement of the associated Planning Agreement and to delegate the function of executing the Agreement to the General Manager.

Council has been delegated the authority to exercise the functions of the Minister for Planning and Environment to make the proposed amendment to the LEP 2011.

RECOMMENDATION

- That Council endorse the Planning Proposal as an amendment to the Cessnock Local Environmental Plan 2011; and
- That Council delegate authority to the General Manager to execute the associated Planning Agreement.

BACKGROUND

The Planning Proposal was lodged with Council on 11 November 2015 and relates to Lot 11 DP 1105639, known as 1443 Wine Country Drive, Rothbury (the 'subject land'). The subject land is identified in **Figure 1**.

Approximately 80 hectares of land surrounding the subject land was rezoned from 1(a) Rural 'A' Zone to R5 Large Lot Residential in 2009 as a component of the Huntlee State Significant Development. The subject land was not included by the State Government in the Huntlee

This is Page 48 of the Agenda of the Ordinary Council Meeting of the Cessnock City Council to be held on 17 May 2017

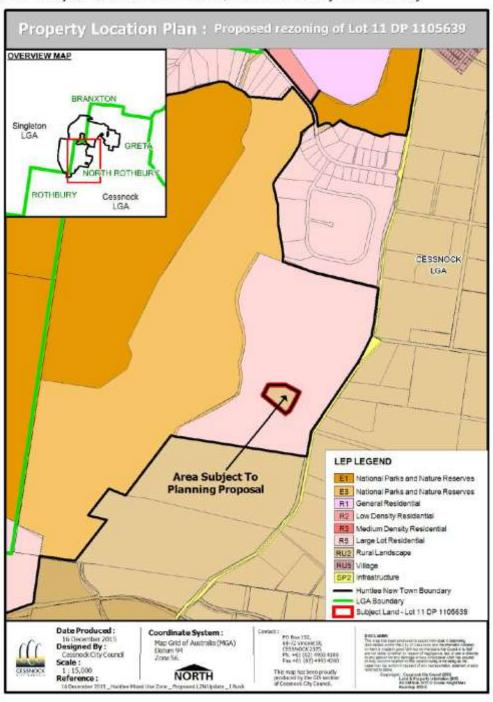
Planning and Environment Report No. PE21/2017



Planning and Environment

Planning Proposal and as such, has become an isolated and significantly undersized parcel of land zoned RU2 Rural Landscape.

Figure 1 - Subject Land: Lot 11 DP 1105639, 1443 Wine Country Drive Rothbury



This is Page 49 of the Agenda of the Ordinary Council Meeting of the Cessnock City Council to be held on 17 May 2017

Planning and Environment Report No. PE21/2017 Planning and Environment



The Planning Proposal was reported to the meeting of Council on 16 March 2016, where it was resolved:

- That Council request a Gateway determination for the Planning Proposal from the Department of Planning and Environment pursuant to the Environmental Planning and Assessment Act 1979.
- That Council request authorisation to exercise the functions of the Minister for Planning under section 59 of the Environmental Planning and Assessment Act 1979 to make the Local Environmental Plan.
- That Council undertake consultation with public authorities and the community as determined by the Department of Planning and Environment Gateway determination.
- 4. That Council receive a report back on the Planning Proposal if unresolved written objections are received during the consultation with the Community; otherwise forward the Planning Proposal to the Department of Planning and Environment requesting that the plan be made.
- That Council support in principal the applicant's 'Heads of Agreement' to enter into a draft Planning Agreement in respect of developer contributions and place the draft Agreement on public exhibition with the Planning Proposal.
- That the draft Voluntary Planning Agreement be reported back to Council following community consultation.

In accordance with the resolution of Council, the Planning Agreement is required to be reported back to Council following the exhibition period. While Council did not receive any submissions during exhibition, the Planning Proposal is also reported back to Council, due to the interrelated nature of the Proposal and Planning Agreement.

Chronology

Date	Brief Description	
11 Nov 2015	Planning Proposal lodged with Council to rezone the subject land from RU2 Rural Landscape Zone to R5 Large Lot Residential Zone and amend the minimum lot size from 40 hectares to 2,000m ² .	
12 February 2016	Proponent submits 'Heads of Agreement' relating to public infrastructure contributions.	
16 March 2016	Council resolves to forward the Planning Proposal to the Department of Planning and Environment for a Gateway determination.	
27 April 2016	Gateway determination issued by the Department of Planning and Environment.	
4 May 2016	Comprehensive request for further information, including request for: an amended Flora and Fauna Assessment; clarification of flood affectation; and submission of Planning Agreement in lieu of developer contributions.	

This is Page 50 of the Agenda of the Ordinary Council Meeting of the Cessnock City Council to be held on 17 May 2017

Planning and Environment Report No. PE21/2017



Planning and Environment

June 2016	Consultation with public authorities commences in accordance with the Gateway determination.
12 Aug 2016	Addendum to Flora and Fauna Assessment provided by proponent to address outstanding information regarding the occurrence of Persoonia pauciflora (North Rothbury Persoonia) and Calyptorhynchus lathami (Glossy Black Cockatoo) within the site.
8 Mar 2017	Final Draft Planning Agreement submitted to Council by proponent.
15 Mar 2017	Public exhibition of the draft Planning Proposal and draft Planning Agreement commences for a period of 28 days.

REPORT/PROPOSAL

The Planning Proposal seeks to rezone the subject land from RU2 Rural Landscape Zone to R5 Large Lot Residential Zone and amend the minimum lot size from 40 hectares to 2,000m². The Planning Proposal will address an anomaly in the LEP 2011, where the subject land retained a rural zoning while the surrounding land was rezoned R5 Large Lot Residential as a component of the Huntlee State Significant Development.

The subject site is a significantly undersized rural allotment, being only 2.05 hectares in area, where the minimum lot size is 40 hectares. The site contains a number of buildings, including a large bed and breakfast establishment, detached cottage and associated farm structures. The southern extent of the site is vegetated with trees, predominantly regrowth Casuarina Woodland. The property generally falls to the south west.

It is considered that the agricultural viability of the property is severely limited, given the property's size, existing land uses occurring on site and proximity to other land zoned for large lot residential purposes.

The Department of Planning and Environment (DoPE) issued a Gateway determination for the Planning Proposal on 27 April 2016. The determination specifies consultation requirements, including the assessment of Aboriginal heritage and flora and fauna. The determination also specifies that the subject land be mapped as an urban release area and that further clarification be provided regarding the extent of flood affectation within the land.

Due to the low impact of the Planning Proposal, the Department of Planning and Environment (DoPE) delegated to Council the authority to exercise the functions of the Minister for Planning and Environment to make the proposed amendment to the LEP 2011.

Flora and Fauna

The Planning Proposal is supported by a Flora and Fauna Assessment dated September 2015 and an addendum to the Assessment, received by Council on 12 August 2016. The addendum provides further advice regarding the occurrence of *Persoonia pauciflora* and *Calyptorhynchus lathami* within the site. The Assessment identifies that there would be no constraints to the proposed rezoning and subsequent development of the land under the *Environment Protection and Biodiversity Conservation Act 1999* or *Threatened Species Conservation Act 1995*. The Assessment concludes that any impacts of the development will

This is Page 51 of the Agenda of the Ordinary Council Meeting of the Cessnock City Council to be held on 17 May 2017

Report To Ordinary Meeting of Council - 17 May 2017

Planning and Environment Report No. PE21/2017

CESSNOCK

Planning and Environment

occur in an area that is already substantially ecologically degraded and has low resilience to natural regeneration.

The proponent's Flora and Fauna Assessment and Addendum were reviewed by Council's Ecologist and the NSW Office of Environment and Heritage (OEH) and found to be satisfactory. OEH noted that threatened species assessments under the *Environmental Planning and Assessment Act 1979* will be required at the development application stage.

Aboriginal heritage

The Planning Proposal was referred to Mindaribba Local Aboriginal Land Council (LALC). The LALC initially advised on 13 September 2016 that the Proposal should be supported by an Aboriginal Cultural Heritage Assessment performed by a qualified Archaeologist and in accordance with the NSW OEH Due Diligence Guidelines. However, Mindaribba's advice was altered on 6 December 2016 due to further advice issued by OEH regarding Aboriginal Cultural Heritage.

Consequently, on 6 December 2016, Mindaribba LALC advised that no further assessment was required at the rezoning phase. Mindaribba LALC noted that any initial ground disturbance requires monitoring by qualified sites' officers for possible exposed archaeological items.

Flooding

At its nearest point, the site is approximately 150 metres from Black Creek. Council's flood modelling for Black Creek, adopted on 18 November 2015, identifies that a portion of the site is impacted by flooding during a 1 percent Annual Exceedance Probability (AEP) event. The area impacted is limited to land adjoining the south western boundary of the site, as shown in Figure 2.

Previous flood assessments carried out in relation to the Huntlee State Significant Site have concluded that the subject property and surrounding land is suitable for rural residential development and that a continuously rising evacuation route is achievable to Wine Country Drive.

The design approach adopted for flood affected lots within the surrounding Huntlee precinct, which is already zoned R5 Large Lot Residential, has been to designate indicative building areas above the 1 percent AEP line at a subdivision stage. This approach is also feasible to address the reasonably minor impact of flooding within the subject site. A flood free evacuation route currently exists from the subject land to Wine Country Drive.

Planning Agreement

The adjacent Huntlee development is subject to a Planning Agreement made pursuant to Section 93F of the Environmental Planning and Assessment Act 1979. The Agreement relates to the payment of development contributions. It is considered that future development on the subject site will also increase demand for community amenities and public services and an equivalent mechanism for collecting development contributions is required.

This is Page 52 of the Agenda of the Ordinary Council Meeting of the Cessnock City Council to be held on 17 May 2017

Report To Ordinary Meeting of Council - 17 May 2017

Planning and Environment Report No. PE21/2017 Planning and Environment



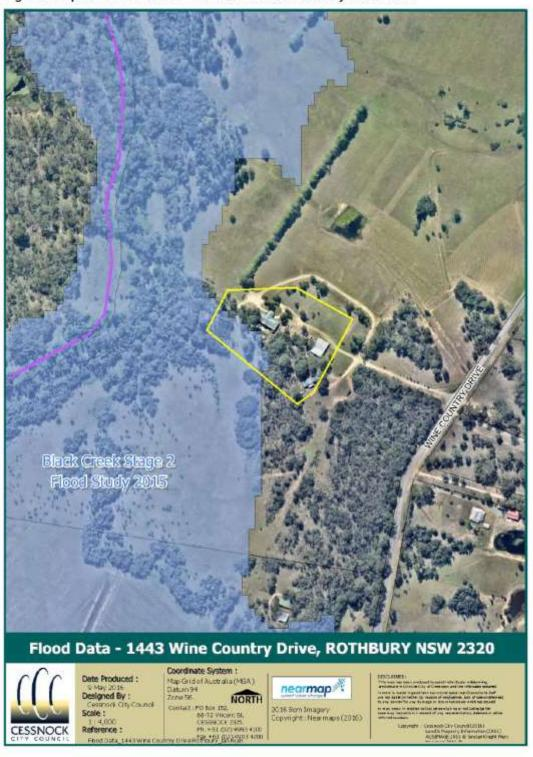
Considerable discussion has occurred between Council and the proponent regarding development contributions. The discussion has resulted in the proponent submitting a draft Planning Agreement in respect of development contributions that is consistent to that provided by Huntlee. The Draft Planning Agreement provides for a development contribution of \$10,240.91 for each of the first seven final lots created by subdivision of the land.

The Planning Proposal and Draft Planning Agreement are provided at **Enclosure 1** and **Enclosure 2**, respectively.

Planning and Environment Report No. PE21/2017 Planning and Environment



Figure 2: Impact of 1 Percent Annual Exceedance Probability Flood Event



This is Page 54 of the Agenda of the Ordinary Council Meeting of the Cessnock City Council to be held on 17 May 2017

Report To Ordinary Meeting of Council - 17 May 2017

Planning and Environment Report No. PE21/2017 Planning and Environment



OPTIONS

Council has the following options:

- Submit the Planning Proposal to the Department of Planning and Environment as an amendment to the Cessnock Local Environmental Plan 2011. This is the recommended option.

CONSULTATION

The Planning Proposal and Planning Agreement were exhibited concurrently between 15 March and 12 April 2017, being 28 days in accordance with the requirements of Section 25D of the *Environmental Planning and Assessment Regulation 2000*, regarding public notice of planning agreements.

No community submissions were received.

Consultation also occurred with the following state agencies in accordance with the Gateway determination:

NSW Aboriginal Land Council

On 6 December 2016, Mindaribba LALC advised that no further assessment was required at the rezoning phase. However, noted that any initial ground disturbance requires monitoring by qualified sites' officers for possible exposed archaeological items.

NSW Office of Environment and Heritage (OEH)

Advice provided on 9 September 2016 raised no objection to the Planning Proposal and supported the recommendations of the Flora and Fauna Report, including Addendum 2. Addendum 2 provided further advice regarding the occurrence of *Persoonia pauciflora* and *Calyptorhynchus lathami* within the site.

OEH noted that threatened species assessments under the EP&A Act will be required at the development application stage and also provided general advice regarding the assessment of Aboriginal cultural heritage.

On 1 December 2017, OEH provided additional clarification regarding Aboriginal cultural heritage. OEH advised that no further Aboriginal cultural heritage assessment is required at the rezoning phase, but recommended that Aboriginal cultural heritage matters continue to be considered as the proposal progresses to the development application stage.

This is Page 55 of the Agenda of the Ordinary Council Meeting of the Cessnock City Council to be held on 17 May 2017

Report To Ordinary Meeting of Council - 17 May 2017

Planning and Environment Report No. PE21/2017



Planning and Environment

NSW Rural Fire Service (RFS)

RFS provided advice on 5 July 2016. RFS raised no objection to the Planning Proposal, subject to a requirement that the future subdivision of the land complies with Planning for Bush Fire Protection 2006.

Transport for NSW - Roads and Maritime Services (RMS)

RMS provided advice on 8 July 2016. RMS raised no objection to the Planning Proposal and amendment to the LEP 2011. RMS noted that the subject land is intended to be serviced with utility connections and local road access provided via the Huntlee internal road network approved within the Huntlee Stage 1 Application.

NSW Mine Subsidence Board (MSB)

MSB provided advice on 22 June 2016. MSB advised that the subject land is not within a proclaimed Mine Subsidence District and is not subject to any building restrictions imposed by the MSB. MSB noted that the provisions of the Mine Subsidence Compensation Act 1961 cover any improvement erected on this land.

A copy of each agency response is included in the Planning Proposal.

In accordance with the requirements of the Gateway determination, the Planning Proposal was updated following public exhibition to reflect the outcome of the community and public agency consultation. The update is administrative in nature and does not affect the intent of the Planning Proposal.

STRATEGIC LINKS

a. Delivery Program

A Sustainable and Healthy Environment: Objective 3.1 Protecting and Enhancing the Natural Environment and the Rural Character of the Area.

Other Plans

The Planning Proposal is considered to be consistent with relevant State Environmental Planning Policies and Section 117 Ministerial Directions.

IMPLICATIONS

a. Policy and Procedural Implications

This Report has regard to the provision of the Environmental Planning and Assessment Act 1979 and associated Regulations. The current status of the planning proposal is identified in the following process.

Planning and Environment Report No. PE21/2017 Planning and Environment



PLAN MAKING PROCESS - LOCAL ENVIRONMENTAL PLAN



This is Page 57 of the Agenda of the Ordinary Council Meeting of the Cessnock City Council to be held on 17 May 2017

Planning and Environment Report No. PE21/2017 Planning and Environment



b. Financial Implications

The cost of finalising the Planning Proposal and Planning Agreement will be met through rezoning fees. This Planning Proposal is considered to be a Category B rezoning application and attracts a Phase 1 fee of \$5,305 and Phase 2 fee of \$9,170.

c. Legislative Implications

The process underway to develop and finalise the Planning Proposal is consistent with Council's statutory responsibilities under the *Environmental Planning and Assessment Act* 1979.

d. Risk Implications

The Planning Proposal will address an anomaly in the LEP 2011, where the subject land retained a rural zoning while the surrounding land was rezoned R5 Large Lot Residential as a component of the Huntlee State Significant Development.

e. Environmental Implications

NIL

f. Other Implications

NIL

CONCLUSION

The Planning Proposal will rezone the subject land from RU2 Rural Landscape Zone to R5 Large Lot Residential Zone and amend the minimum lot size from 40 hectares to 2,000m².

The Planning Proposal and associated Planning Agreement were placed on public exhibition for 28 days in accordance with the requirements of Section 25D of the *Environmental Planning and Assessment Regulation 2000*, regarding public notice of planning agreements. No submissions were received. Public authorities consulted raised no objections to the Planning Proposal and the requirements of the Gateway determination have been addressed in full.

It is recommended that Council now endorse the Planning Proposal as an amendment to the Cessnock Local Environmental Plan 2011 and delegate the function of executing the associated Planning Agreement to the General Manager.

ENCLOSURES

- 1 Planning Proposal
- 2 Draft Planning Agreement